

BOOK 148 PAGE 600

WARRANTY DEED

394

FOR AND IN CONSIDERATION of the sum of Ten Dollars (\$10.00) cash in hand paid and other good and valuable consideration, the receipt and sufficiency of which is hereby acknowledged, We, H. L. McCrory and wife, PATTIE SUE McCrory, Grantors, do hereby convey and forever warrant unto E. A. KRAFT, JR., Grantee, the following described real property lying and being situated in the City of Canton, Madison County, Mississippi, to-wit:

A lot or parcel of land fronting 123 feet on the west side of U. S. Highway No. 51 (North Liberty Street), Canton, Madison County, Mississippi, and more particularly described as follows:

Beginning at a point on the north fence line of the L. O. Wright property that is 960 feet north 17 degrees 50 minutes East along said highway west R.O.W. line from the intersection with the south line of Freys Lane and run North 74 degrees 00 minutes West along the existing fence for 103.3 feet to a fence corner; thence North 16 degrees 50 minutes East along the existing east fence line of said Wright property for 126.3 feet to a point; thence South 72 degrees 10 minutes East for 105.5 to a point on said highway R.O.W. line; thence South 17 degrees 50 minutes West along said highway R.O.W. line for 123 feet to the point of beginning.

SUBJECT ONLY to the following, to-wit:

1. City of Canton, County of Madison and State of Mississippi ad valorem taxes for the year 1977 which shall be prorated as follows: Grantors NONE Grantees ALL.

2. City of Canton, Mississippi, Zoning Ordinance, as amended.

WITNESS OUR SIGNATURES on this the 31st day of January, 1977.

H. L. McCrory
H. L. McCrory
Pattie Sue McCrory
Pattie Sue McCrory


BOOK 148 PAGE 601

STATE OF MISSISSIPPI
COUNTY OF MADISON

PERSONALLY APPEARED before me, the undersigned authority in and for the jurisdiction above mentioned, H. L. McCrory and wife, PATTIE SUE McCrory, who acknowledged to me that they did sign and deliver the above and foregoing instrument on the date and for the purposes therein stated.

GIVEN UNDER MY HAND and official seal on this the 31st day of January, 1977.

William S. Smith Vany
Notary Public



STATE OF MISSISSIPPI, County of Madison:

Billy V. Cooper, Clerk of the Chancery Court of said County, certify that the within instrument was filed for record in my office this 2 day of February, 1977, at 3:03 o'clock P. M., and was duly recorded on the 8 day of February, 1977, Book No. 148 on Page 600 in my office.

Witness my hand and seal of office, this the 8 of February, 1977.

BILLY V. COOPER, Clerk

By Shashun D. C.

FOR AND IN CONSIDERATION of the sum of Ten Dollars (\$10.00), cash in hand paid and other good and valuable consideration, the receipt and sufficiency of which is hereby acknowledged, I, HENRY COOPER, do hereby convey and Quitclaim unto ANGIE COOPER, the following described real property lying and being situated in Madison County, Mississippi, to-wit:

A parcel of land fronting 210 feet on the South side of a county public road, containing 1 acre, more or less, lying and being situated in the NW 1/4 NW 1/4 of Section 5, Township 8 North, Range 4 East, Madison County, Mississippi, and more particularly described as follows:

Commencing at the intersection of a fence line representing the West line of said Section 5 with the South line of a county public road (said intersection also representing the NW corner of the Spencer Black Lot as conveyed by deed recorded in Deed-book 114 at page 402 in the records of the Chancery Clerk of Madison County, Mississippi) and run Easterly along the South line of said road for 706.5 feet to the point of beginning of the property herein described (said point of beginning being 210 feet west of a fence corner representing the NW corner of the Johnnie Slaughter lot as conveyed by deed recorded in Deedbook 97 at page 81 in the records of said Clerk); thence west along the south line of said road for 210 feet to a point; thence east for 210 feet to a point; thence north for 210 feet to the point of beginning.

WITNESS MY SIGNATURE on this the 15 day of ^{January} ~~May~~, 1977.

Henry Cooper
HENRY COOPER

STATE OF MISSISSIPPI
COUNTY OF MADISON

Personally appeared before me, the undersigned authority in and for the jurisdiction above mentioned, HENRY COOPER, who, acknowledged that he did sign and deliver the foregoing instrument on the date and for the purpose therein stated.

GIVEN UNDER MY HAND AND OFFICIAL SEAL on this the 15 day of ^{January} ~~May~~, 1977.

[Signature]
NOTARY PUBLIC

SEAL
MY COMMISSION EXPIRES:
My Commission Expires Feb. 15, 1978

STATE OF MISSISSIPPI, County of Madison:

Billy V. Cooper, Clerk of the Chancery Court of said County, certify that the within instrument was filed for record in my office this 3 day of February, 1977, at 11:50 o'clock PM, and was duly recorded on the 8 day of February, 1977, Book No. 148 on Page 602 in my office.

Witness my hand and seal of office, this the 8 of February, 1977.

BILLY V. COOPER, Clerk

By [Signature] D.C.

BOOK 148 PAGE 603
QUITCLAIM DEED

INDEXED

399

IN CONSIDERATION of the sum of Ten Dollars (\$10.00) cash in hand paid the undersigned and other good and valuable considerations, the receipt and sufficiency of all which is hereby acknowledged, I, RICHARD WAYNE PARKER, do hereby convey and quitclaim unto EDDIE NEAL and CAROLYN MINOR NEAL, husband and wife, as tenants by the entirety with the right of survivorship and not as tenants in common, a certain parcel of land lying and being situated in Section 18, Township 8 North, Range 2 East, Madison County, Mississippi and being more particularly described as follows:

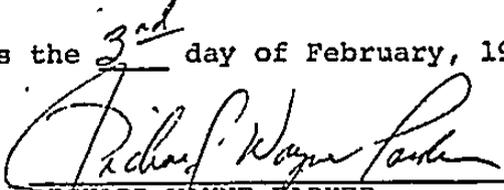
Commencing at the Southeast corner of SW 1/4 of Section 18, Township 8 North, Range 2 East; thence run West along the South line of Section 18 for a distance of 481.8 feet to a point, which point is on the East boundary line of that certain property heretofore conveyed to Eddie Neal and Carolyn Minor Neal by Warranty Deed dated September 29, 1976 and recorded in Book 147 on Page 79 of the Office of the Chancery Clerk of Madison County, Mississippi; from said point turn right and thence run North $0^{\circ} 3'$ East a distance of 926.4' to a point which point is on the North right-of-way of a graveled road and said point being the Point of Beginning of the herein described tract; thence continue North $0^{\circ} 3'$ East for a distance of 113.1' to a point; thence turn left and run North $89^{\circ} 46'$ West for a distance of 319.3' to a point which is on the North right-of-way of a graveled road; thence turn left and run along the North right-of-way of the said graveled road South $60^{\circ} 1'$ East for a distance of 74.1' to a point; thence turn left and continue along the North right-of-way of the said gravel road South $73^{\circ} 4'$ East for a distance of 266.5' and the Point of Beginning. (The above described tract is the same tract described in that certain deed recorded in Book 147 at Page 246 in the office of the Chancery Clerk of Madison County, Mississippi).

The Grantor herein does convey and quitclaim unto the Grantees herein any minerals, if any, in and under the land in which the Grantor has an interest.

Grantees agree to pay the 1977 ad valorem taxes.

Grantor warrants that the above described land is no part of his homestead.

WITNESS MY signature this the 3rd day of February, 1977.


RICHARD WAYNE PARKER

BOOK 143 PAGE 604

STATE OF MISSISSIPPI)
COUNTY OF HINDS)

ACKNOWLEDGMENT

PERSONALLY APPEARED before me, the undersigned authority, in and for said County and State aforesaid, the within named RICHARD WAYNE PARKER, who acknowledged that he signed and delivered the foregoing instrument on the day and year therein mentioned as his act and deed.

GIVEN UNDER my hand and official seal, this 3rd day of February, 1977.

Rudell Brooks
NOTARY PUBLIC

My Comm. Expires: 3/12/80




STATE OF MISSISSIPPI, County of Madison:

I, Billy V. Cooper, Clerk of the Chancery Court of said County, certify that the within instrument was filed for record in my office this 3 day of February, 1977, at 4:00 o'clock P. M., and was duly recorded on the 8 day of February, 1977, Book No. 143 on Page 603 in my office.

Witness my hand and seal of office, this the 8 of February, 1977.

BILLY V. COOPER, Clerk

By [Signature] D. C.



§

For a valuable consideration not necessary here to mention cash in hand paid to grantors by the grantees herein, the receipt and sufficiency of which are hereby acknowledged, We, Lee Van Collins and James Collins do hereby sell, convey and warrant unto WOODFLO CORPORATION a Mississippi Corporation, subject to the terms and provisions, hereof, all merchantable pine timber situated upon that land located in Madison County, Mississippi, described as:

INDEXED

Hark Collins Estate, % Bee Collins, R 4, Box 149, Sharon, Ms.
Section 4, Township 11, Range 4 East
E $\frac{1}{2}$, SE $\frac{1}{2}$ & Res. 80 acres

Grantees shall have the right of ingress and egress across said above described land to cut and remove said timber.

Grantees shall have a period of 12 months from date of this timber deed to cut and remove said timber.

Witness my, our signatures this 3rd day of February 19 77.

WITNESSES

SIGNATURE

James Smith
James Collins

Lee Van Collins
James Collins

Sworn to and subscribed before me this 3 day of February 19 77.

My Com expires 5-4-77

Lucille B. Ballast
Notary Public



STATE OF MISSISSIPPI, County of Madison:

Billy V. Cooper, Clerk of the Chancery Court of said County, certify that the within instrument was filed for record in my office this 3 day of February, 1977, at 4:00 o'clock P. M., and was duly recorded on the 8 day of February, 1977, Book No. 148 on Page 605 in my office.

Witness my hand and seal of office, this the 8 of February, 1977.

BILLY V. COOPER, Clerk

By Shashun D. C.

RIGHT-OF-WAY

INDEXED

In consideration of the sum of One Dollar (\$1.00) cash in hand this day paid and other good and valuable consideration, the adequacy and receipt of all of which is hereby acknowledged, the undersigned (hereinafter called Grantor) do hereby grant, sell and quitclaim to South Central Bell Telephone Company, its licenses, agents, successors, assigns, and allied and associated companies (hereinafter called Grantee) a right of way to construct, operate, maintain, add or remove such lines or systems of communications or related services as the Grantee may require, consisting of:

- (1) poles, guys, anchors, aerial cables and wires;
- (2) Buried cables and wires, cable terminals, markers, splicing boxes and pedestals;
- (3) Conduits, manholes, markers; underground cables and wires;
- (4) and other amplifiers, boxes and appurtenances or devises

upon, over and under a strip of land ten (10) feet wide upon, over and across Lots 3 and 4, Annandale North Subdivision, Madison County, Mississippi, said right of way and easement being more particularly described as follows:

A strip of land ten (10) feet in width across Lots 3 and 4, Annandale North, a subdivision, as shown by map or plat thereof on file in the office of the Chancery Clerk of Madison County, Mississippi, in Plat Book 6 at Page 6 thereof, adjacent to, parallel with and on the North side of, that certain right of way for water lines heretofore executed by Grantor to third parties.

and, to the fullest extent the undersigned has the power to grant, if at all, over, along and under the public roads, streets, or highways adjoining said property.

The following rights are also granted: to allow any other person or company to attach wires or lay cable or conduit within the right of way for communications or electric power transmission or distribution; ingress and egress to said right of way at all times; to clear the land and keep it cleared of all trees, undergrowth or other obstructions within the easement area; to trim and cut and keep trimmed and cut all dead, weak, leaning or dangerous trees or limbs outside of the right of way area which might interfere with or fall upon the lines or systems of communications or power transmission or distribution. In addition to the cash consideration recited hereinabove Grantee agrees to pay Grantor an additional \$.06 per foot before the above rights are exercised.

It is understood and agreed that Grantor intends, in the future, to construct a residence on the above described Lots 3 and 4 and, in connection with said residence, will construct a concrete or similar type driveway on a portion of said lots which driveway will cross the right of way herein granted to Grantee. Nothing herein contained shall, in any way, be construed as prohibiting Grantor, its agents, contractors or assigns from constructing such driveway in a location chosen by Grantor along, over or across said right of way. In the event any facilities of Grantee are located in such a manner so as to prevent or interfere with the construction and maintenance of said driveway Grantee will remove, lower or relocate its facilities at its sole cost and expense. Grantor shall not be responsible for loss, injury or damage done or alleged to have been done to Grantee's right of way or to any property or facilities of Grantee located in, on, over or under said right of way which loss, injury or damage might result from, be related to or connected in any way with the construction, maintenance, repair or use of said driveway or residence of Grantor. In the event Grantee damages or removes any portion of said driveway for the purposes herein.

granted Grantee shall repair, replace and restore the same to as good or better condition in a good and workmanlike manner at the sole cost and expense of Grantee and at no cost, expense or obligation of Grantor.

To have and to hold the above granted easement to South Central Bell Telephone Company, its successors and assigns so long as the same may be used by or useful to said Grantee.

WITNESS OUR SIGNATURES this, the 30 day of

October, 1976.

Frank X. Lawrence
GRANTOR

Julia A. Green
WITNESS

BOOK 143 PAGE 609

STATE OF MISSISSIPPI

COUNTY OF Madison

Personally came and appeared before me, the undersigned authority in and for the jurisdiction aforesaid the within named, Frank Lawrence and Julia A. Green, who acknowledged to me that they signed and delivered the above and foregoing instrument of writing on the day and year therein mentioned.

GIVEN UNDER MY HAND AND OFFICIAL SEAL OF OFFICE, this, the 21 day of October, 1976.

Marilyn Stegall
NOTARY PUBLIC

MY COMMISSION EXPIRES:

My Commission Expires Oct. 9, 1977

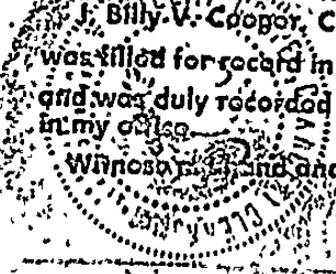
STATE OF MISSISSIPPI, County of Madison:

Billy V. Cooper, Clerk of the Chancery Court of said County, certify that the within instrument was filed for record in my office this 3 day of February, 1977, at 4:15 o'clock P.M., and was duly recorded on the 8 day of February, 1977, Book No. 148 on Page 606 in my office.

Witness my hand and seal of office, this the 8 of February, 1977.

BILLY V. COOPER, Clerk

By Shashery D.C.



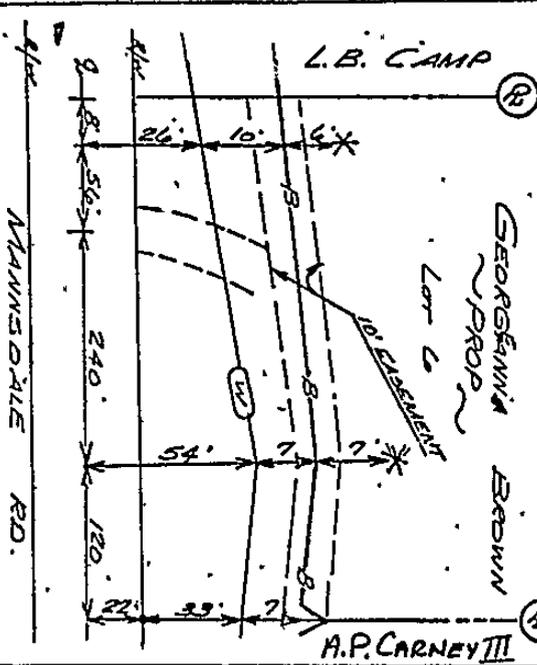
18 8

Name and Post Office Address of Grantor
George Anne and Brown
1 Box Bldg
Madison, Miss. 39110

Exchange Line
Name (Name)
None
Exchange Line
MADISON
Tributary to (Exchange)

The property is bounded where the line enters and leaves this property by the property of:
A. P. Carney III on the WEST
L. B. Camp on the EAST
The poles (or stakes) have the following identifications:
N/A

Authority
PASTOR
Area
MISSISSIPPI
Approved
Title
DISTRICT ENGINEER
NORTH



INDEXED

FORM 8416 SC
MARCH, 1973

RIGHT-OF-WAY EASEMENT

In consideration of the sum of money hereinafter set out and other good and valuable consideration, the adequacy and receipt of which is hereby acknowledged from the South Central Bell Telephone Company, the undersigned, owner(s) of the premises described below, do hereby grant to the South Central Bell Telephone Company, its licenses, agents, successors, assigns, and allied and associated companies, a right of way easement to construct, operate, maintain, add or remove such lines or systems of communications or related services as the grantee may require, consisting of:

- (1) poles, guys, anchors, aerial cables and wires;
- (2) Buried cables and wires, cable terminals, markers, splicing boxes and pedestals;
- (3) Conduits, manholes, markers, underground cables and wires;
- (4) and other amplifiers, boxes, appurtenances or devices

upon over and under a strip of land 10 feet wide across the following lands in Madison County, State of Miss. generally described as follows: SAID STRIP BEING LOCATED ADJACENT & PARALLEL TO MANNSDALE RD AS SHOWN IN ABOVE SKETCH, BEING IN SEC 23 T8N R1E

and, to the fullest extent the undersigned has the power to grant, if at all, over, along and under the roads, streets, or highways adjoining or through said property.

The following rights are also granted: to allow any other person or company to attach wires or lay cable or conduit within the right of way for communications or electric power transmission or distribution; ingress and egress to said premises at all times; to clear the land and keep it cleared of all trees, undergrowth or other obstructions within the easement area; to trim and cut and keep trimmed and cut all dead, weak, leaning or dangerous trees or limbs outside of the easement area which might interfere with or fall upon the lines or systems of communications or power transmission or distribution.

The receipt of Twenty Five and Forty-Four /100 Dollars (\$25.44) is hereby acknowledged by the undersigned.

To have and to hold the above granted easement unto South Central Bell Telephone Company, its successors and assigns forever.

IN WITNESS WHEREOF, the undersigned has signed and sealed this document on Nov 18, 1974 caused this instrument to be executed by its duly authorized agent

Signed, sealed and delivered in the presence of:

George Anne Brown L.S.
GEORGE ANNE BROWN L.S.

Witness
W. R. Shultz

Name of Corporation

Attest: Corporate Officer

By: Title

BURR
L&S
3/11/610

BOOK 143 PAGE 611

611

STATE OF MISSISSIPPI

COUNTY OF MADISON

Personally appeared before me, the undersigned authority in and for said county and state, the within named W. R. THORNTON, one of the subscribing witnesses to the foregoing instrument, who being first duly sworn, deposeth and saith that he saw the above-named _____ and GEORGE ANN BROWN whose names are subscribed thereto, sign and deliver the same to South Central Bell Telephone Company, a corporation; and that he, this affiant, subscribed his name as a witness thereto in the presence of said _____ and GEORGE ANN BROWN.

W. R. Thornton

Sworn to and subscribed before me on this 3 day of

February, 19 77



Billy V. Cooper Ch. Clerk
Notary Public

By: Shashung D.C.

STATE OF MISSISSIPPI, County of Madison:

I, Billy V. Cooper, Clerk of the Chancery Court of said County, certify that the within instrument was filed for record in my office this 3 day of February, 1977, at 4:15 o'clock P. M., and was duly recorded on the 8 day of February, 1977, Book No. 143 on Page 611 in my office.

Witness my hand and seal of office, this the 8 of February, 1977.

BILLY V. COOPER, Clerk

By Shashung D. C.

403

BOOK 143 PAGE 612

SEE ATTACHED SKETCH SHEETS 1 THRU 2

Name and Post Office Address of Grantor: O. J. SHARPE

City: MISSISSIPPI

State: MISS.

Exchange Line (Exchange): MAISON

The property is bounded where the line enters and leaves this property by the property of: DR. BOZEMAN on the SOUTH side.

The poles (or stakes) have the following identification: N/A

to: N/A

Authority: Dist. 257R classification: ASC

Area: MISSISSIPPI

Approved: O. J. SHARPE

Title: DISTRICT ENGINEER

RIGHT-OF-WAY EASEMENT

FORM 8416 SC MARCH, 1973

In consideration of the sum of money hereinafter set out and other good and valuable consideration, the adequacy and receipt of which is hereby acknowledged from the South Central Bell Telephone Company, the undersigned, owner(s) of the premises described below, do hereby grant to the South Central Bell Telephone Company, its licenses, agents, successors, assigns, and allied and associated companies, a right of way easement to construct, operate, maintain, add or remove such lines or systems of communications or related services as the grantee may require, consisting of:

- (1) poles, guys, anchors, aerial cables and wires;
- (2) Buried cables and wires, cable terminals, markers, splicing boxes and pedestals;
- (3) Conduits, manholes, markers, underground cables and wires;
- (4) and other amplifiers, boxes, appurtenances or devices

upon over and under a strip of land 10 feet wide across the following lands in MADISON County, State of MISS. generally described as follows: SAID STRIP BEING LOCATED ADJACENT AND PARALLEL TO BOZEMAN RD. AND COUNTY RD. AS SHOWN IN ATTACHED SKETCH, BEING IN SEC. 30 T8N R2E AND SEC. 24 T8N R1E and, to the fullest extent the undersigned has the power to grant, if at all, over, along and under the roads, streets, or highways adjoining or through said property.

The following rights are also granted: to allow any other person or company to attach wires or lay cable or conduit within the right of way for communications or electric power transmission or distributor ingress and egress to said premises at all times; to clear the land and keep it cleared of all trees, undergrowth or other obstructions within the easement area; to trim and cut and keep trimmed and cut all dead, weak, leaning or dangerous trees or limbs outside of the easement area which might interfere with or fall upon the lines or systems of communications or power transmission or distribution.

The receipt of Five Hundred Fifty and 00/100 and Eighty-Six 1100 Dollars (\$551.25) is hereby acknowledged by the undersigned.

To have and to hold the above granted easement unto South Central Bell Telephone Company, its successors and assigns forever.

IN WITNESS WHEREOF, the undersigned has signed and sealed this document on Nov 11, 1976 caused this instrument to be executed by its duly authorized agent

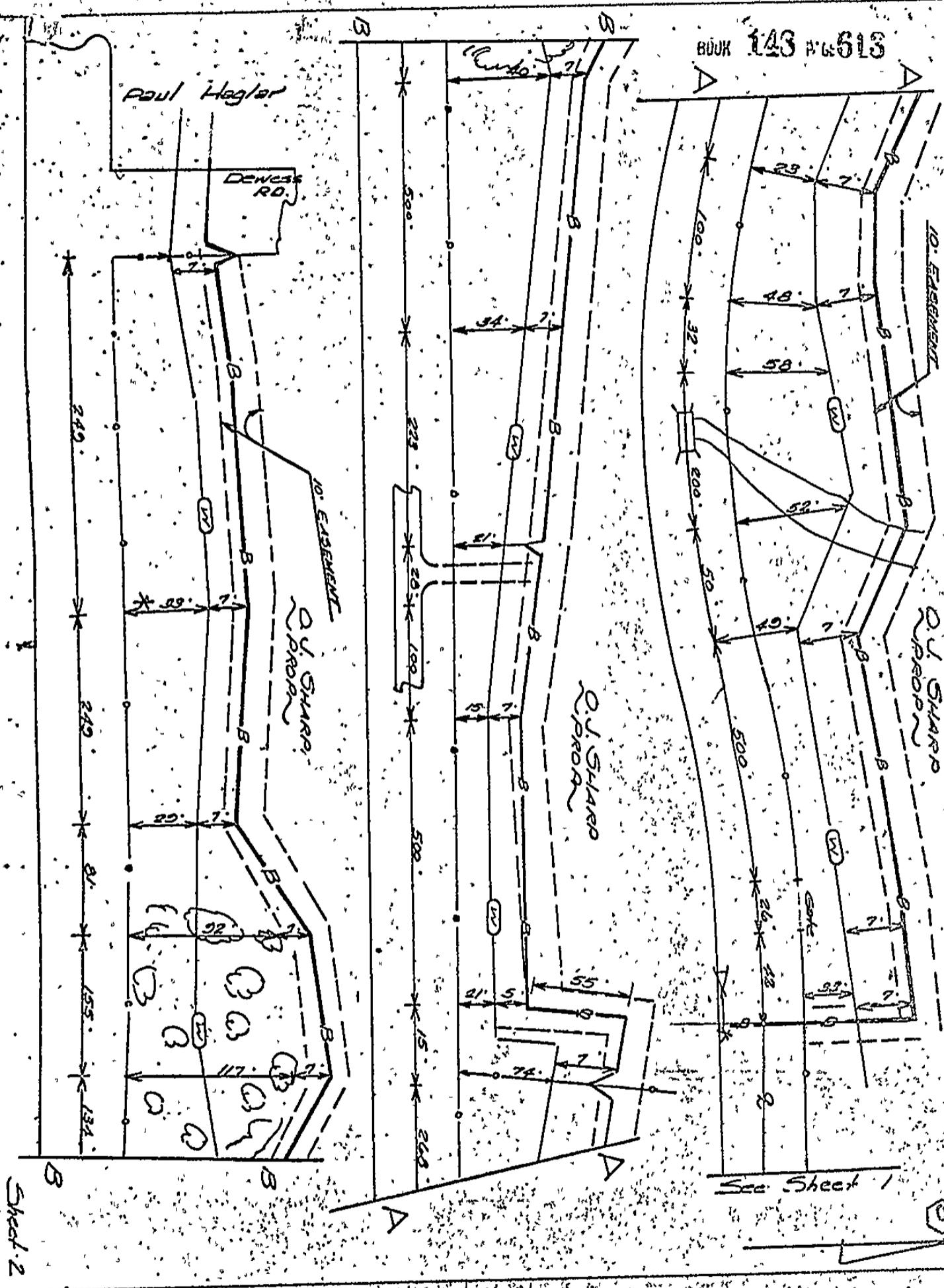
Signed, sealed and delivered in the presence of:

Witness: W. R. Shanton

O. J. SHARPE L.S.
O. J. Sharpe L.S.
Name of Corporation

Attest: _____ Corporate Officer

By: _____ Title:



Sheet 2

See Sheet 1

5

193

BOOK 148 PAGE 615
404 INDEXED

SEE ATTACHED SKETCH

Name and Post Office Address of Grantor: P. W. BOZEMAN
RT. 1
MADISON, MISS.

Toll Line or Exchange Line tributary to: MADISON
 (Name) (Exchange)

The property is bounded where the line enters and leaves this property by the property of:
MURRY COX, JR. on the SOUTH
O. J. SHARPE on the NORTH

The poles (or stakes) have the following identification: N/A

to: N/A

Authority: P-9257R classification: 945C

Area: MISSISSIPPI

Approved: R.S. CLARK

Title: DISTRICT ENGINEER
NORTH

RIGHT-OF-WAY EASEMENT

FORM 8416 SC
MARCH, 1973

In consideration of the sum of money hereinafter set out and other good and valuable consideration, the adequacy and receipt of which is hereby acknowledged from the South Central Bell Telephone Company, the undersigned, owner(s) of the premises described below, do hereby grant to the South Central Bell Telephone Company, its licenses, agents, successors, assigns, and allied and associated companies, a right of way easement to construct, operate, maintain, add or remove such lines or systems of communications or related services as the grantee may require, consisting of:

- (1) poles, guys, anchors, aerial cables and wires,
- (2) Buried cables and wires, cable terminals, markers, splicing boxes and pedestals;
- (3) Conduits, manholes, markers, underground cables and wires;
- (4) and other amplifiers, boxes, appurtenances or devices

upon over and under a strip of land 10 feet wide across the following lands in MADISON County, State of Miss. generally described as follows: SAID STRIP BEING LOCATED ADJACENT AND PARALLEL TO BOZEMAN RD AS SHOWN IN ATTACHED SKETCH, BEING IN SEC 31 T8N R2E ANY DAMAGE TO CABLE THROUGH USE OF PROPERTY SHALL BE AT TELEPHONE CO. EXPENSE and, to the fullest extent the undersigned has the power to grant, if at all, over, along and under the roads, streets, or highways adjoining or through said property.

The following rights are also granted: to allow any other person or company to attach wires or lay cable or conduit within the right of way for communications or electric power transmission or distributor ingress and egress to said premises at all times; to clear the land and keep it cleared of all trees, undergrowth or other obstructions within the easement area; to trim and cut and keep trimmed and cut all dead, weak, leaning or dangerous trees or limbs outside of the easement area which might interfere with or fall upon the lines or systems of communications or power transmission or distribution.

The receipt of ONE HUNDRED TWO AND FORTY TWO /100 Dollars (\$102.42) is hereby acknowledged by the undersigned.

To have and to hold the above granted easement unto South Central Bell Telephone Company, its successors and assigns forever.

IN WITNESS WHEREOF, the undersigned has signed and sealed this document on DEC 30, 1974, caused this instrument to be executed by its duly authorized agent

Signed, sealed and delivered in the presence of: P. W. BOZEMAN L.S.

Witness: W. R. SHANTON L.S.

Name of Corporation

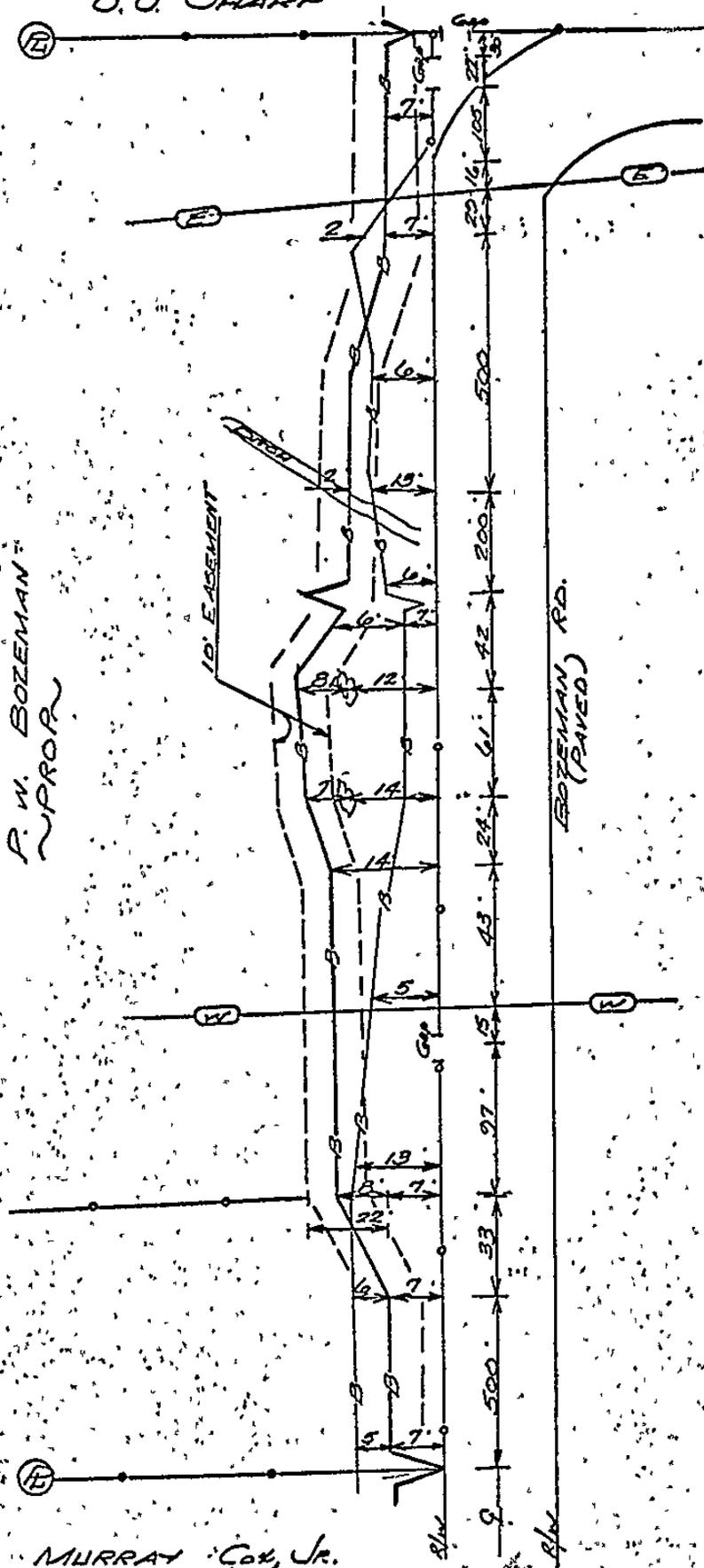
Attest: Corporate Officer By: Title:

O. J. SHARP

4

BOOK 143 PAGE 616

P. W. BOZEMAN
-UPROD-



MURRAY Cox, Jr.

194

405 BOOK 143 PAGE 618

INDEXED

SEE ATTACHED SKETCH SHEET 1 THRU 2

Name and Post Office Address of Grantor MURRAY Cox Jr
PO Box 148
MADISON MS.

Toll Line Madison
 Line (Name)

Exchange Line MADISON
 tributary to (Exchange)

The property is bounded where the line enters and leaves this property by the property of:
BOZEMAN RD on the EAST
BOZEMAN RD on the NORTH

The poles (or stakes) have the following Identification: N/A

to N/A

Authority P-92677E classification 9267E

Area MISSISSIPPI

Approved R.E. COX

Title DISTRICT ENGINEER

NORTH

RIGHT-OF-WAY EASEMENT

FORM 8416 SC MARCH, 1973

In consideration of the sum of money hereinafter set out and other good and valuable consideration, the adequacy and receipt of which is hereby acknowledged from the South Central Bell Telephone Company, the undersigned, owner(s) of the premises described below, do hereby grant to the South Central Bell Telephone Company, its licenses, agents, successors, assigns, and allied and associated companies, a right of way easement to construct, operate, maintain, add or remove such lines or systems of communications or related services as the grantee may require, consisting of:

- (1) poles, guys, anchors, aerial cables and wires;
- (2) Burled cables and wires, cable terminals, markers, splicing boxes and pedestals;..
- (3) Conduits, manholes, markers, underground cables and wires;
- (4) and other amplifiers, boxes, appurtenances or devices

over and under a strip of land 10 feet wide across the following lands in MADISON County, State of MISS. generally described as follows: SAID STRIP BEING LOCATED

ADJACENT AND PARALLEL TO BOZEMAN RD AS SHOWN IN ATTACHED SKETCH, IN SEC. 1 T1N R1E, SEC 36 T8N R1E AND SEC. 31 T8N R2E

and, to the fullest extent the undersigned has the power to grant, if at all, over, along and under the roads, streets, or highways adjoining or through said property.

The following rights are also granted: to allow any other person or company to attach wires or lay cable or conduit within the right of way for communications, or electric power transmission or distribution; ingress and egress to said premises at all times; to clear the land and keep it cleared of all trees, undergrowth or other obstructions within the easement area; to trim and cut and keep trimmed and cut all dead, weak, leaning or dangerous trees or limbs outside of the easement area which might interfere with or fall upon the lines or systems of communications or power transmission or distribution.

The receipt of TWO HUNDRED and EIGHTY EIGHT /100 Dollars (\$288.00) is hereby acknowledged by the undersigned.

To have and to hold the above granted easement unto South Central Bell Telephone Company, its successors and assigns forever.

signed and sealed this document

IN WITNESS WHEREOF, the undersigned has caused this instrument to be executed by its duly authorized agent on Nov 2, 1976

Signed, sealed and delivered in the presence of:

M.S. Cox Jr. L.S.
M.S. Cox L.S.

Witness
W.R. Shanton

Name of Corporation

Attest: Corporate Officer

By: Title:

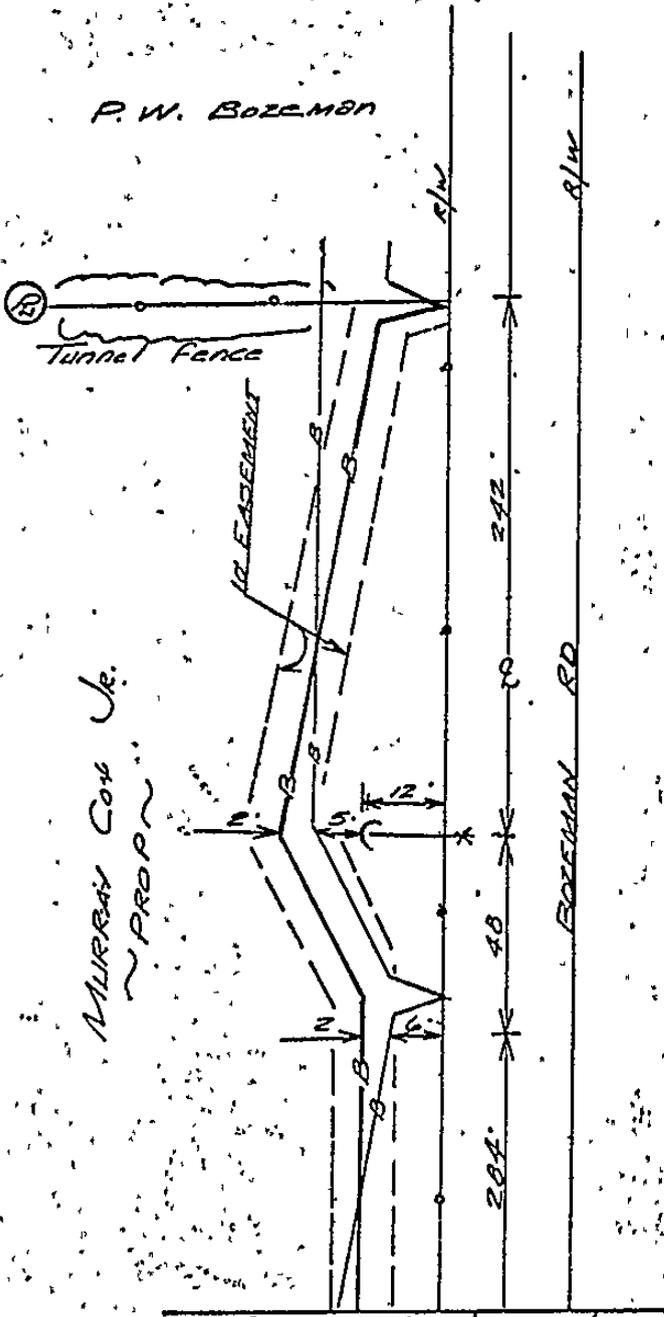
2 27

BOOK 143 P. 620

3



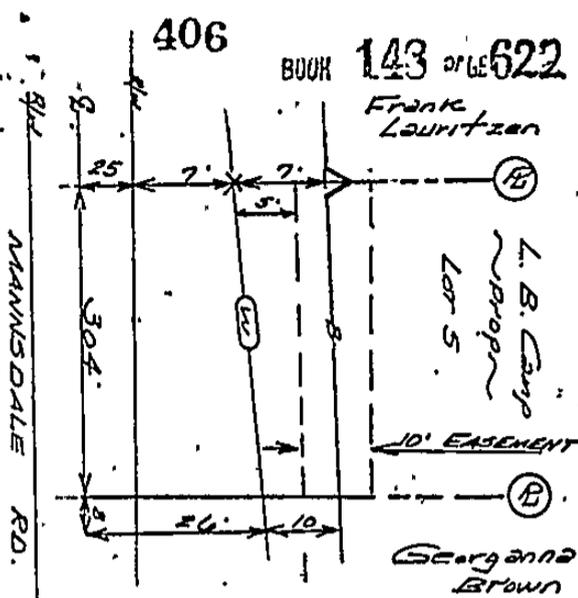
P. W. BOZEMAN



MURRAY COX JR.
PROP.

See Sheet no. 1

Sheet 2



INDEXED

Name and Post Office Address of Grantor: L. B. Camp
5153 Rockwood Rd.
Jackson, MS

Toll Line: NONE
 Line (Name): NONE

Exchange Line: MADISON
 tributary to (Exchange):

The property is bounded where the line enters and leaves this property by the property of:
GEORGINA BROWN on the EAST
FRANK LAURITZEN on the WEST

The poles (or stakes) have the following Identification: N/A

to: N/A

Authority: PLASTER classification: ASC

Area: MISSISSIPPI

Approved: D. S. L. O. R. D.

Title: DISTRICT ENGINEER
NORTH

RIGHT-OF-WAY EASEMENT

FORM 8416 SC
 MARCH, 1973

In consideration of the sum of money hereinafter set out and other good and valuable consideration, the adequacy and receipt of which is hereby acknowledged from the South Central Bell Telephone Company, the undersigned, owner(s) of the premises described below, do hereby grant to the South Central Bell Telephone Company, its licenses, agents, successors, assigns, and allied and associated companies, a right of way easement to construct, operate, maintain, add or remove such lines or systems of communications or related services as the grantee may require, consisting of:

- (1) poles, guys, anchors, aerial cables and wires;
- (2) Burled cables and wires, cable terminals, markers, splicing boxes and pedestals;
- (3) Conduits, manholes, markers, underground cables and wires;
- (4) and other amplifiers, boxes, appurtenances or devices

upon over and under a strip of land 10 feet wide across the following lands in MADISON County, State of MISS. generally described as follows: SAID STRIP BEING LOCATED ADJACENT & PARALLEL TO MANNSDALE RD AS SHOWN IN ABOVE SKETCH, BEING IN SEC 23 T8N R1E

and, to the fullest extent the undersigned has the power to grant, if at all, over, along and under the roads, streets, or highways adjoining or through said property.

The following rights are also granted: to allow any other person or company to attach wires or lay cable or conduit within the right of way for communications or electric power transmission or distribution; ingress and egress to said premises at all times; to clear the land and keep it cleared of all trees, undergrowth or other obstructions within the easement area; to trim and cut and keep trimmed and cut all dead, weak, leaning or dangerous trees or limbs outside of the easement area which might interfere with or fall upon the lines or systems of communications or power transmission or distribution.

The receipt of EIGHTEEN and TWENTY FOUR /100 Dollars (\$18.24) is hereby acknowledged by the undersigned.

To have and to hold the above granted easement unto South Central Bell Telephone Company, its successors and assigns forever.

IN WITNESS WHEREOF, the undersigned signed and sealed this document on Nov. 9, 1976, caused this instrument to be executed by its duly authorized agent

Signed, sealed and delivered in the presence of:

Witness: W. P. Shanton

L. B. CAMP L.S.
[Signature] L.S.
 Name of Corporation

Attest: _____
 Corporate Officer

By: _____
 Title: _____

STATE OF MISSISSIPPI

COUNTY OF MADISON

Personally appeared before me, the undersigned authority in and for said county and state, the within named W. R. THORNTON, one of the subscribing witnesses to the foregoing instrument, who being first duly sworn, depose and saith that he saw the above-named

_____ and L. B. CAMP

whose names are subscribed thereto, sign and deliver the same to South Central Bell Telephone Company, a corporation; and that he, this affiant, subscribed his name as a witness thereto in the presence of said

_____ and L. B. CAMP

W. R. Thornton



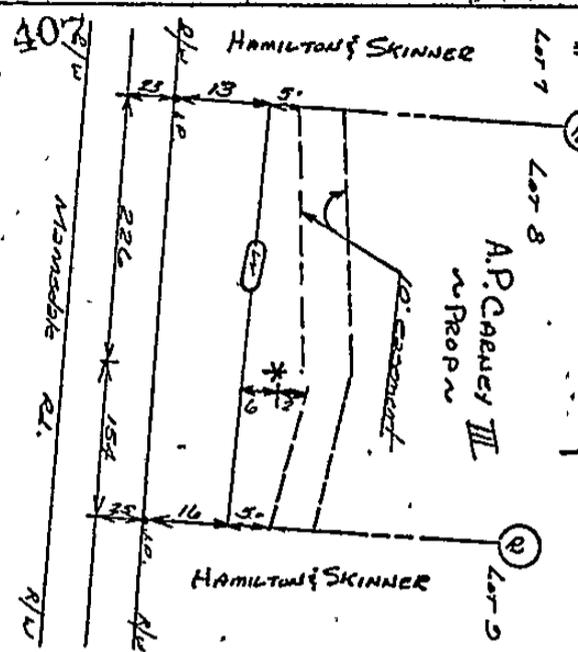
swore to and subscribed before me on this 3 day of February, 19 27.

Billy V. Cooper, Ch. Clerk
Notary Public
By: [Signature] D.C.

STATE OF MISSISSIPPI, County of Madison:
I, Billy V. Cooper, Clerk of the Chancery Court of said County, certify that the within instrument was filed for record in my office this 3 day of February, 19 27, at 4:15 o'clock P. M., and was duly recorded on the 8 day of February, 19 27, Book No. 143 on Page 622 in my office.

Witness my hand and seal of office, this the 8 of February, 19 27.

BILLY V. COOPER, Clerk
By [Signature] D.C.



INDEXED

Name and Post Office Address of Grantor: A.P. Carney III
5208 N. STATE ST.
JACKSON

Exchange Line or Line (Name): MAISON MISS
 Exchange Line (Exchange): MISS

The property is bounded where the line enters and leaves this property by the property of: Hamilton & Skinner of the EAST of the WEST. The poles (or stakes) have the following identification: N/A

Authority: P-92577K classification 945-C
 Area: MISSISSIPPI
 Approved: P. E. Carson
 Title: DISTRICT ENGINEER
NORTH

RIGHT-OF-WAY EASEMENT

FORM 8416 3C
MARCH, 1973

In consideration of the sum of money hereinafter set out and other good and valuable consideration, the adequacy and receipt of which is hereby acknowledged from the South Central Bell Telephone Company, the undersigned, owner(s) of the premises described below, do hereby grant to the South Central Bell Telephone Company, its licenses, agents, successors, assigns, and allied and associate companies, a right of way easement to construct, operate, maintain, add or remove such lines or systems of communications or related services as the grantee may require, consisting of:

- (1) poles, guys, anchors, aerial cables and wires;
- (2) Buried cables and wires, cable terminals, markers, splicing boxes and pedestals;
- (3) Conduits, manholes, markers, underground cables and wires;
- (4) and other amplifiers, boxes, appurtenances or devices

upon over and under a strip of land 10 feet wide across the following lands in MADISON County, State of MISS generally described as follows: SAID STRIP BEING LOCATED

ADJACENT & PARALLEL TO COUNTY ROAD AS SHOWN IN SKETCH OF LOT 8 ANNANDALE NORTH SUBDIVISION SEC 23 T8N R1E

and, to the fullest extent the undersigned has the power to grant, if at all, over, along and under the roads, streets, or highways adjoining or through said property.

The following rights are also granted: to allow any other person or company to attach wires or lay cable or conduit within the right of way for communications or electric power transmission or distribution; ingress and egress to said premises at all times; to clear the land and keep it cleared of all trees, undergrowth or other obstructions within the easement area; to trim and cut and keep trimmed and cut all dead, weak, leaning or dangerous trees or limbs outside of the easement area which might interfere with or fall upon the lines or systems of communications or power transmission or distribution.

The receipt of TWENTY-TWO and EIGHTY /100 Dollars (\$22.80) is hereby acknowledged by the undersigned.

To have and to hold the above granted easement unto South Central Bell Telephone Company, its successors and assigns forever.

IN WITNESS WHEREOF, the undersigned has signed and sealed this document on DEC 1, 1976, caused this instrument to be executed by its duly authorized agent

Signed, sealed and delivered in the presence of: A.P. CARNEY III L.S.
A.P. Carney III L.S.
 Name of Corporation

Attest: W.R. Shanton Corporate Officer
 By: _____ Title: _____

123 REC-6-24

408

BOOK 143 PAGE 626

SEE ATTACHED SKETCH

INDEXED

10 48

Name and Post Office Address of Grantor William S. Haughton
CHARLES L. STUBBS
PO LEWIS GUAY BOULEVARD
JACKSON, MISS.
 Title JACKSON, MISS. (Name)
 Exchange line None or None (Exchange)
 tributary to None (Exchange)
 The property is bounded where the line enters and leaves this property by the property of:
SEE SKETCH on the WEST
SEBASTIANA BROWN on the WEST
 The poles (or stakes) have the following identification: N/A
 to N/A
 Authority PAGE 718 classification PAGE
 Area MISSISSIPPI
 Approved P.E.C. 100
 Title DISTRICT ENGINEER
NORTH

RIGHT-OF-WAY EASEMENT

FORM 8416 5C MARCH, 1973

In consideration of the sum of money hereinafter set out and other good and valuable consideration, the adequacy and receipt of which is hereby acknowledged from the South Central Bell Telephone Company, the undersigned, owner(s) of the premises described below, do hereby grant to the South Central Bell Telephone Company, its licensees, agents, successors, assigns, and allied and associated companies, a right of way easement to construct, operate, maintain, add or remove such lines or systems of communications or related services as the grantee may require, consisting of:

- (1) poles, guys, anchors, aerial cables and wires;
- (2) Buried cables and wires, cable terminals; markers, splicing boxes and pedestals;
- (3) Conduits, manholes, markers, underground cables and wires;
- (4) and other amplifiers, boxes, appurtenances or devices

upon over and under a strip of land 10 feet wide across the following lands in MADISON County, State of MISS. generally described as follows: SAID STRIP BEING LOCATED ADJACENT & PARALLEL TO COUNTY ROADS AS SHOWN IN ATTACHED SKETCH, BEING IN SEC 23 T8N R1E

and, to the fullest extent the undersigned has the power to grant, if at all, over, along and under the roads, streets, or highways adjoining or through said property.

The following rights are also granted; to allow any other person or company to attach wires or lay cable or conduit within the right of way for communications or electric power transmission or distribution; ingress and egress to said premises at all times; to clear the land and keep it cleared of all trees, undergrowth or other obstructions within the easement area; to trim and cut and keep trimmed and cut all dead, weak, leaning or dangerous trees or limbs outside of the easement area which might interfere with or fall upon the lines or systems of communications or power transmission or distribution.

The receipt of ONE and 00 /100 Dollars (\$1.00) is hereby acknowledged by the undersigned.

To have and to hold the above granted easement unto South Central Bell Telephone Company, its successors and assigns forever.

IN WITNESS WHEREOF, the undersigned has signed and sealed this document on Nov 9, 1976 caused this instrument to be executed by its duly authorized agent

Signed, sealed and delivered in the presence of:

Witness W. R. Shenton

William S. Haughton L.S.
Charles L. Stubbs L.S.

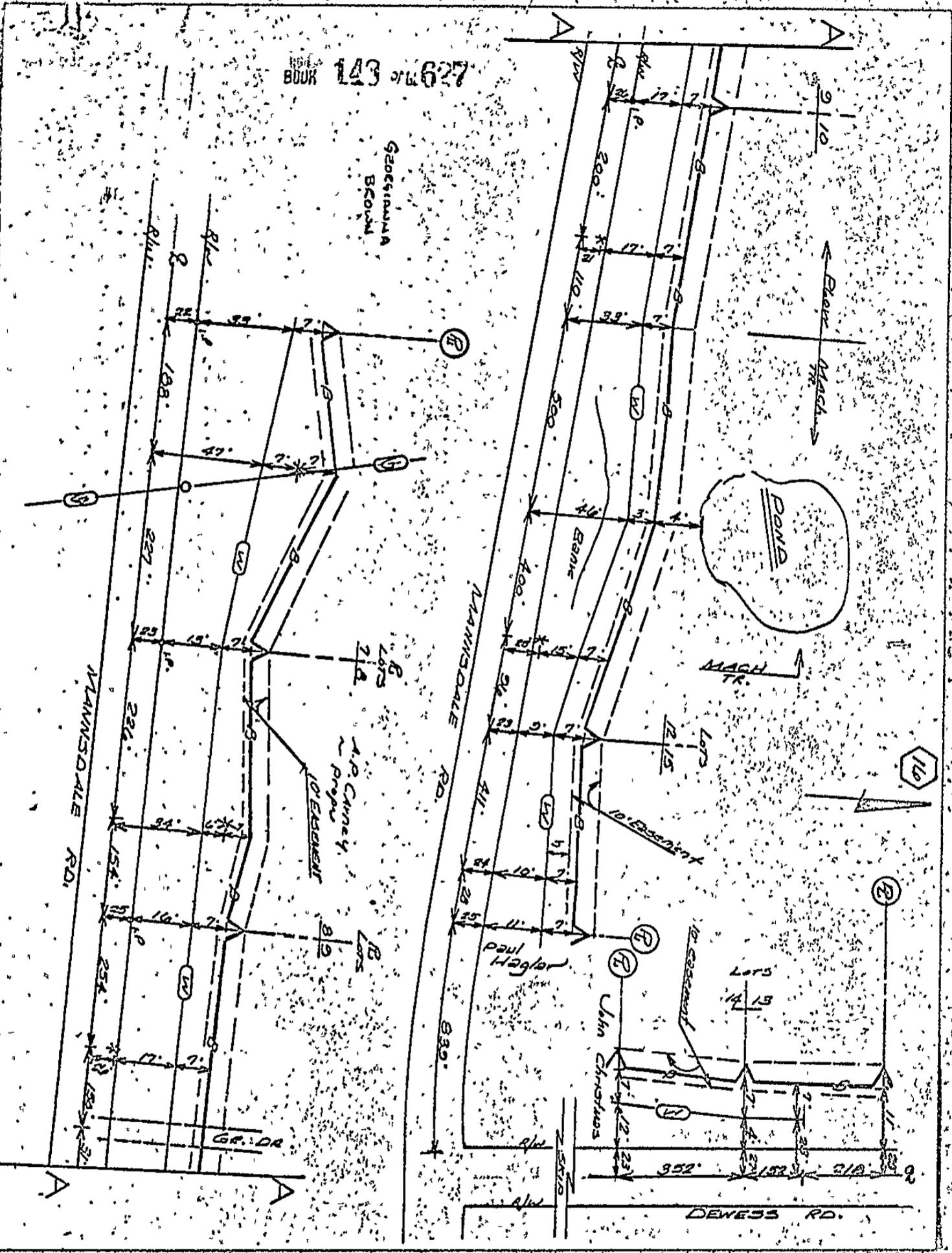
Name of Corporation

Attest: Corporate Officer

By: Title:

BOOK 143 of 627

GEORGINA BROWN



BOOK 143 of 628

STATE OF MISSISSIPPI

COUNTY OF MADISON

Personally appeared before me, the undersigned authority in and for said county and state, the within named W. R. THORNTON, one of the subscribing witnesses to the foregoing instrument, who being first duly sworn, deposeth and saith that he saw the above-named WILLIAM S. HAMILTON and CHARLES S. SKINNER whose names are subscribed thereto, sign and deliver the same to South Central Bell Telephone Company, a corporation; and that he, this affiant, subscribed his name as a witness thereto in the presence of said WILLIAM S. HAMILTON and CHARLES S. SKINNER.

W. R. Thornton

Sworn to and subscribed before me on this 3 day of February, 19 77.



Billy V. Cooper Ch. Clerk
Notary Public
By: Shelley, D.C.

STATE OF MISSISSIPPI, County of Madison:

I, Billy V. Cooper, Clerk of the Chancery Court of said County, certify that the within instrument was filed for record in my office this 3 day of February, 1977, at 4:15 o'clock P.M., and was duly recorded on the 8 day of February, 1977, Book No. 148 on Page 626 in my office.

Witness my hand and seal of office, this the 8 of February, 1977.

BILLY V. COOPER, Clerk

By Shelley, D.C.

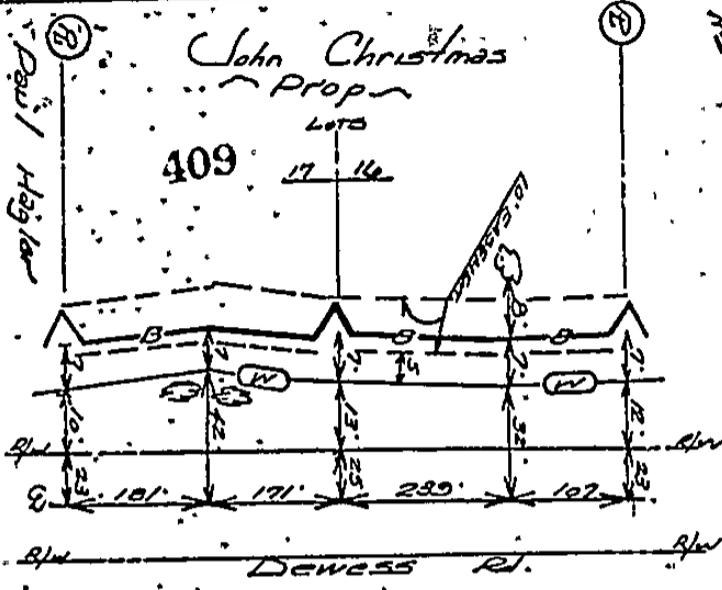
15 4

Name and Post Office Address of Grantor John Christmas
2337 SABATINA
JACKSON MS

INDEXED
Line of Exchange Line MAISON
tributary to (Exchange)

The property is bounded where the line enters and leaves this property by the property of:
Paul Hagler on the South
on the South

The poles (or stakes) have the following Identification:
to N/A
Authority P2357R classification 95C
Area MISSISSIPPI
Approved Q2357R
Title DISTRICT ENGINEER
NORTH



FORM 8416 SC MARCH, 1973

RIGHT-OF-WAY EASEMENT

In consideration of the sum of money hereinafter set out and other good and valuable consideration, the adequacy and receipt of which is hereby acknowledged from the South Central Bell Telephone Company, the undersigned, owner(s) of the premises described below, do hereby grant to the South Central Bell Telephone Company, its licenses, agents, successors, assigns, and allied and associated companies, a right of way easement to construct, operate, maintain, add or remove such lines or systems of communications or related services as the grantee may require, consisting of:

- (1) poles, guys, anchors, aerial cables and wires;
- (2) Buried cables and wires, cable terminals, markers, splicing boxes and pedestals;
- (3) Conduits, manholes, markers, underground cables and wires;
- (4) and other amplifiers, boxes, appurtenances or devices

upon over and under a strip of land 10 feet wide across the following lands in Madison County, State of Miss generally described as follows: SAID STRIP BEING LOCATED ADJACENT & PARALLEL TO DEWESS RD. AS SHOWN IN ABOVE SKETCH, BEING IN SEC 23 T8N R1E

and, to the fullest extent the undersigned has the power to grant, if at all, over, along and under the roads, streets, or highways adjoining or through said property.

The following rights are also granted: to allow any other person or company to attach wires or lay cable or conduit within the right of way for communications or electric power transmission or distribution; ingress and egress to said premises at all times; to clear the land and keep it cleared of all trees, undergrowth or other obstructions within the easement area; to trim and cut and keep trimmed and cut all dead, weak, leaning or dangerous trees or limbs outside of the easement area which might interfere with or fall upon the lines or systems of communications or power transmission or distribution.

The receipt of Forty-Two and 00 /100 Dollars (\$42.00) is hereby acknowledged by the undersigned.

To have and to hold the above granted easement unto South Central Bell Telephone Company, its successors and assigns forever.

IN WITNESS WHEREOF, the undersigned has signed and sealed this document on Dec 1, 1976, caused this instrument to be executed by its duly authorized agent

Signed, sealed and delivered in the presence of:
Witness W.R. Shanta
John H. Christmas L.S.
Name of Corporation

Attest: Corporate Officer By: T.H.L.

BLOCK 143 RE 629

BOOK 143 PAGES 630

STATE OF MISSISSIPPI

COUNTY OF Madison

Personally appeared before me, the undersigned authority in and for said county and state, the within named W. R. THORNTON, one of the subscribing witnesses to the foregoing instrument, who being first duly sworn, deposes and saith that he saw the above-named

_____ and JOHN CHRISTMAS

whose names are subscribed thereto, sign and deliver the same to South Central Bell Telephone Company, a corporation; and that he, this affiant, subscribed his name as a witness thereto in the presence of said

_____ and JOHN CHRISTMAS

W. R. Thornton

Sworn to and subscribed before me on this 3 day of

February, 19 27.

Billy V. Cooper Ch. Clerk
Notary Public

By: Shelley, D.C.

STATE OF MISSISSIPPI, County of Madison:

I, Billy V. Cooper, Clerk of the Chancery Court of said County, certify that the within Instrument was filed for record in my office this 3 day of February, 1927, at 4:15 o'clock P.M., and was duly recorded on the 8 day of February, 1927, Book No. 148 on Page 629 in my office.

Witness my hand and seal of office, this the 9 of February, 1927

BILLY V. COOPER, Clerk

By Shelley, D. C.

14 7-1 BOOK 148 PAGE 631

Name and Post Office Address of Grantor PAUL HAGLER
P.O. Box 201
CANTON, MS.

Toll Line or Exchange Line tributary to MADISON
(Name)
(Exchange)

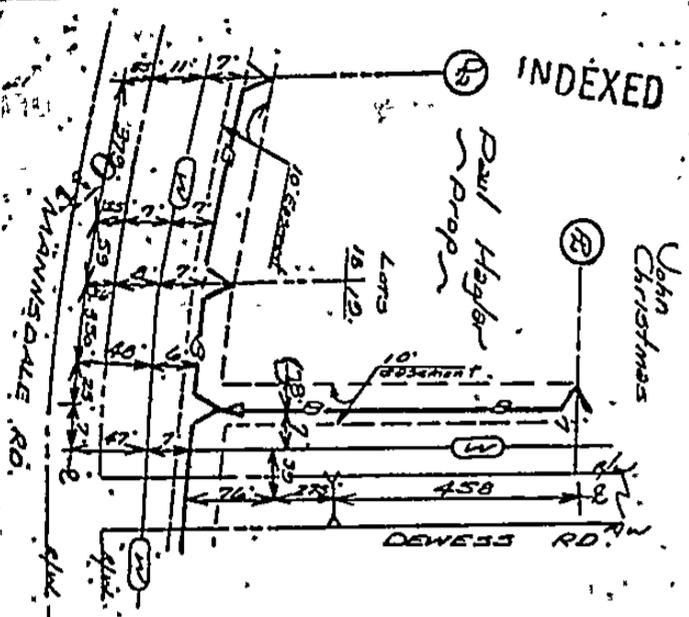
The property is bounded where the line enters and leaves this property by the property of:

SEWESS RD. on the EAST
SEE SKETCH on the EAST

The poles (or stakes) have the following identification:

N/A.
N/A.

Authority P-9257R classification ASAC.
 Area MISSISSIPPI
 Approved Q.E.C. JONES
 Title DISTRICT ENGINEER
NORTH



RIGHT-OF-WAY EASEMENT

FORM 8416 SC MARCH, 1973

In consideration of the sum of money hereinafter set out and other good and valuable consideration, the adequacy and receipt of which is hereby acknowledged from the South Central Bell Telephone Company, the undersigned, owner(s) of the premises described below, do hereby grant to the South Central Bell Telephone Company, its licenses, agents, successors, assigns, and allied and associated companies, a right of way easement to construct, operate, maintain, add or remove such lines or systems of communications or related services as the grantee may require, consisting of:

- (1) poles, guys, anchors, aerial cables and wires;
- (2) Buried cables and wires, cable terminals, markers, splicing boxes and pedestals;
- (3) Conduits, manholes, markers, underground cables and wires;
- (4) and other amplifiers, boxes, appurtenances or devices

upon over and under a strip of land 10 feet wide across the following lands in MADISON County, State of MISS. generally described as follows: SAID STRIP BEING LOCATED ADJACENT & PARALLEL TO COUNTY ROADS AS SHOWN IN ABOVE SKETCH, BEING IN SEC 23 T8N R1E

and, to the fullest extent the undersigned has the power to grant, if at all, over, along and under the roads, streets, or highways adjoining or through said property.

The following rights are also granted: to allow any other person or company to attach wires or lay cable or conduit within the right of way for communications or electric power transmission or distribution; ingress and egress to said premises at all times; to clear the land and keep it cleared of all trees, undergrowth or other obstructions within the easement area; to trim and cut and keep trimmed and cut all dead, weak, leaning or dangerous trees or limbs outside of the easement area which might interfere with or fall upon the lines or systems of communications or power transmission or distribution.

The receipt of NINETY SEVEN and SEVENTY FOUR /100 Dollars (\$97.74) is hereby acknowledged by the undersigned.

To have and to hold the above granted easement unto South Central Bell Telephone Company, its successors and assigns forever.

IN WITNESS WHEREOF, the undersigned has caused this instrument to be executed by its duly authorized agent on DEC 1, 1976

Signed, sealed and delivered in the presence of:

PAUL HAGLER L.S.

Witness

Paul Hagler L.S.

Kelgia Hagler
W.R. Shantz

Name of Corporation

Attest: Corporate Officer

By: Title:

INDEXED

13 11


Name and Post Office Address of Grantor James R Young Jr
4716 Harker
Jackson, Ms.

Line or Exchange Line (Name) Madison
tributary to (Exchange)

The property is bounded where the line enters and leaves this property by the property of:
James Travis III on the South
M S Gehee on the North
The poles (or stakes) have the following identification: N/A

Authority P-92577R classification 945C
Area Mississippi
Approved R L Jones
Title District Engineer
NORTH

412



RIGHT-OF-WAY EASEMENT

FORM 8416 SC MARCH, 1973

In consideration of the sum of money hereinafter set out and other good and valuable consideration, the adequacy and receipt of which is hereby acknowledged from the South Central Bell Telephone Company, the undersigned, owner(s) of the premises described below, do hereby grant to the South Central Bell Telephone Company, its licenses, agents, successors, assigns, and allied and associated companies, a right of way easement to construct, operate, maintain, add or remove such lines or systems of communications or related services as the grantee may require, consisting of:

- (1) poles, guys, anchors, aerial cables and wires;
- (2) Buried cables and wires, cable terminals, markers, splicing boxes and pedestals;
- (3) Conduits, manholes, markers, underground cables and wires;
- (4) and other amplifiers, boxes, appurtenances or devices

upon over and under a strip of land 10 feet wide across the following lands in Madison County, State of Miss. generally described as follows: Said Strip being located adjacent & parallel to Hunters Cove Street of Quail Ridge Subdivision as shown in above sketch being in Sec. 18 T8N R2E.

and, to the fullest extent the undersigned has the power to grant, if at all, over, along and under the roads, streets, or highways adjoining or through said property.

The following rights are also granted: to allow any other person or company to attach wires or lay cable or conduit within the right of way for communications or electric power transmission or distribution; ingress and egress to said premises at all times; to clear the land and keep it cleared of all trees, undergrowth or other obstructions within the easement area; to trim and cut and keep trimmed and cut all dead, weak, leaning or dangerous trees or limbs outside of the easement area which might interfere with or fall upon the lines or systems of communications or power transmission or distribution.

The receipt of Twenty Seven and Sixty /100 Dollars (\$27.60) is hereby acknowledged by the undersigned.

To have and to hold the above granted easement unto South Central Bell Telephone Company, its successors and assigns forever.

signed and sealed this document on Nov 17, 1976, caused this instrument to be executed by its duly authorized agent

Signed, sealed and delivered in the presence of: James R Young Jr L.S.

Witness W. R. Shanta L.S.

Name of Corporation

Attest: Corporate Officer By: _____

BOOK 123 PAGE 635

BOOK 148 PAGE 637
413

SEE ATTACHED SKETCH.

INDEXED

Name and Post Office Address of Grantor: Page 115 GEHRE 11

Exchange Line or Tributary to: MAISON (Exchange)

Line (Name): None

The property is bounded where the line enters and leaves this property by the property of: SEE SKETCH on the _____ on the _____

The poles (or stakes) have the following identification: N/A

Authority: N/A

Area: MISSISSIPPI classification 945C

Approved: DR. J. W. ...

Title: DISTRICT ENGINEER NORTH

RIGHT-OF-WAY EASEMENT

FORM 8416 SC
MARCH 1973

In consideration of the sum of money hereinafter set out and other good and valuable consideration, the adequacy and receipt of which is hereby acknowledged from the South Central Bell Telephone Company, the undersigned, owner(s) of the premises described below, do hereby grant to the South Central Bell Telephone Company, its licenses, agents, successors, assigns, and allied and associated companies, a right of way easement to construct, operate, maintain, and/or remove such lines or systems of communications or related services as the grantee may require, consisting of:

- (1) poles, guys, anchors, aerial cables and wires;
- (2) Buried cables and wires, cable terminals, markers, splicing boxes and pedestals;
- (3) Conduits, manholes, markers, underground cables and wires,
- (4) and other amplifiers, boxes, appurtenances or devices

upon over, and under, a strip of land 10 feet wide across the following lands in MADISON County, State of MISS. generally described as follows: SAID STRIP BEING LOCATED ADJACENT & PARALLEL TO STREETS OF QUAIL RIDGE SUBDIVISION AS SHOWN IN ATTACHED SKETCH, BEING IN SEC 18 T8N R2E

and, to the fullest extent the undersigned has the power to grant, if at all, over, along and under the roads, streets, or highways adjoining or through said property.

The following rights are also granted to allow any other person or company to attach wires or lay cable or conduit within the right of way for communications or electric power transmission or distribution; ingress and egress to said premises at all times; to clear the land and keep it cleared of all trees, undergrowth or other obstructions within the easement area, to trim and cut and keep trimmed and cut all dead, weak, leaning or dangerous trees or limbs outside of the easement area which might interfere with or fall upon the lines or systems of communications or power transmission or distribution.

The receipt of ONE and 00 /100 Dollars (\$ 1.00) is hereby acknowledged by the undersigned.

To have and to hold the above granted easement unto South Central Bell Telephone Company, its successors and assigns forever.

III WITNESS WHEREOF, the undersigned has signed and sealed this document on Nov 1, 1976 caused this instrument to be executed by its duly authorized agent.

Signed, sealed and delivered in the presence of:

Witness
W.B. Shenton

Roger Lane McShay L.S.
Personal L.S.

Attest: _____
Corporate Officer

Name of Corporation
By: _____
Title

County Rd.

BOOK 143 PAGE 638

MS GEHEE PROP.
SEE PERMIT # 10

James Travis III
Lot 5

RICHARD A. YOUNG
Lot 4

MS GEHEE PROP.

10' EASEMENT

250'

HUNTERS COVE

Lot 6

Lot 7

Lot 8

Lot 9

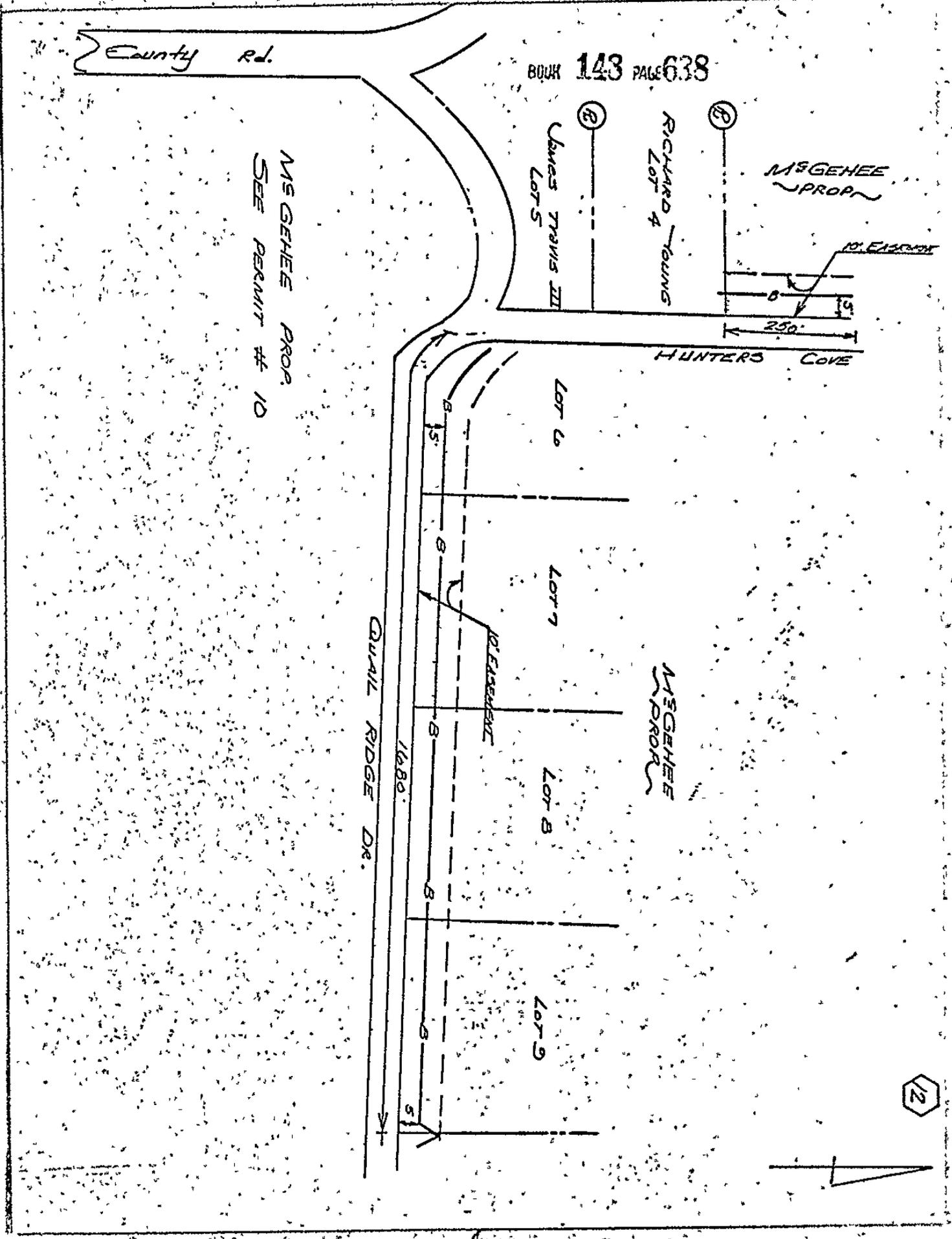
MS GEHEE PROP.

10' EASEMENT

QUAIL RIDGE DR.

1680'

12



STATE OF MISSISSIPPI

COUNTY OF MADISON

Personally appeared before me, the undersigned authority in and for said county and state, the within named W. R. THORNTON, one of the subscribing witnesses to the foregoing instrument, who being first duly sworn, deposed and saith that he saw the above-named _____ and ROGER MCGEE JR.

whose names are subscribed thereto, sign and deliver the same to South Central Bell Telephone Company, a corporation; and that he, this affiant, subscribed his name as a witness thereto in the presence of said _____ and ROGER MCGEE JR.

W. R. Thornton

Sworn to and subscribed before me on this 3 day of

February, 19 77.



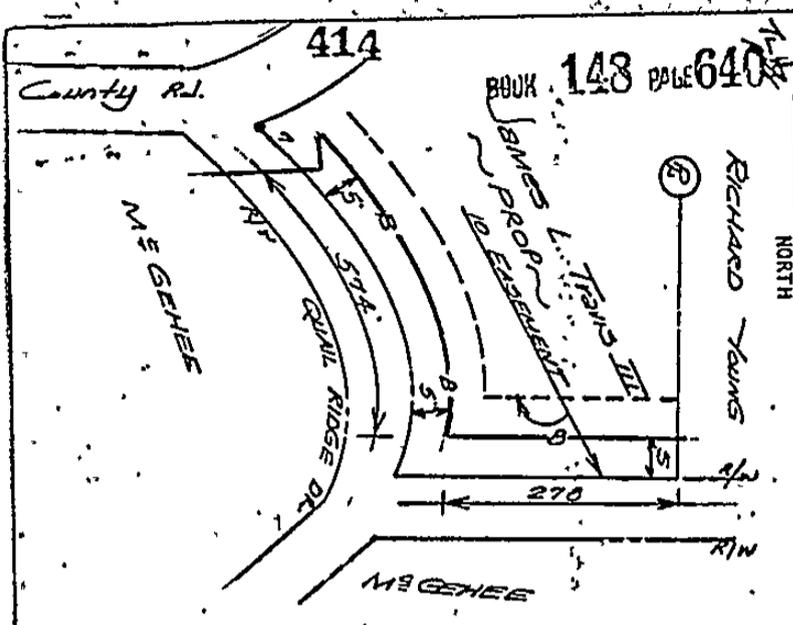
Billy V. Cooper Ch. Clerk
Notary Public
My: Shashmy, D.C.

STATE OF MISSISSIPPI, County of Madison:

I, Billy V. Cooper, Clerk of the Chancery Court of said County, certify that the within instrument was filed for record in my office this 3 day of February, 19 77, at 4:15 o'clock P.M., and was duly recorded on the 8 day of February, 19 77, Book No. 148 on Page 639 in my office.

Witness my hand and seal of office, this the 8 of February, 19 77.

BILLY V. COOPER, Clerk
By Shashmy, D. C.



Name and Post Office Address of Grantor: JAMES L. TRAVIS III
202 HUNTER RD.
BRADON MS. 39022

Toll Line: None
 Exchange Line: MADISON
 of: (Name)
 tributary to: (Exchange)

The property is bounded where the line enters and leaves this property by the property of: QUAIL RIDGE RD. on the SOUTH County: Kemper (Hunters Cove) on the EAST The poles (or stakes) have the following Identification: N/A

Authority: D-9257R Classification: 945C
 Area: MISSISSIPPI
 Approved: R. L. Jones
 Title: DISTRICT ENGINEER
NORTH

FORM 8416 SC
 MARCH, 1973

RIGHT-OF-WAY EASEMENT

In consideration of the sum of money hereinafter set out and other good and valuable consideration, the adequacy and receipt of which is hereby acknowledged from the South Central Bell Telephone Company, the undersigned, owner(s) of the premises described below, do hereby grant to the South Central Bell Telephone Company, its licenses, agents, successors, assigns, and allied and associated companies, a right of way easement to construct, operate, maintain, add or remove such lines or systems of communications or related services as the grantee may require, consisting of:

- (1) poles, guys, anchors, aerial cables and wires;
- (2) Buried cables and wires, cable terminals, markers, splicing boxes and pedestals;
- (3) Conduits, manholes, markers, underground cables and wires;
- (4) and other amplifiers, boxes, appurtenances or devices

upon over and under a strip of land 10 feet wide across the following lands in MADISON County, State of Miss. generally described as follows: SAID STRIP BEING LOCATED ADJACENT AND PARALLEL TO QUAIL RIDGE DR & HUNTERS COVE STREETS OF QUAIL RIDGE SUBDIVISION, BEING IN SEC 18 T8N R2E KEMP CABLE 20' FROM BASE OF TREE and, to the fullest extent the undersigned has the power to grant, if at all, over, along and under the roads, streets, or highways adjoining or through said property.

The following rights are also granted: to allow any other person or company to attach wires or lay cable or conduit within the right of way for communications or electric power transmission or distribution; ingress and egress to said premises at all times; to clear the land and keep it cleared of all trees, undergrowth or other obstructions within the easement area; to trim and cut and keep trimmed and cut all dead, weak, leaning or dangerous trees or limbs outside of the easement area which might interfere with or fall upon the lines or systems of communications or power transmission or distribution.

The receipt of FIFTY ONE and TWELVE /100 Dollars (\$51.12) is hereby acknowledged by the undersigned.

To have and to hold the above granted easement unto South Central Bell Telephone Company, its successors and assigns forever.

IN WITNESS WHEREOF, the undersigned has signed and sealed this document on Nov 16, 1974 caused this instrument to be executed by its duly authorized agent

Signed, sealed and delivered in the presence of:

Witness
W. R. Shute

James L. Travis III L.S.
JAMES L. TRAVIS III L.S.

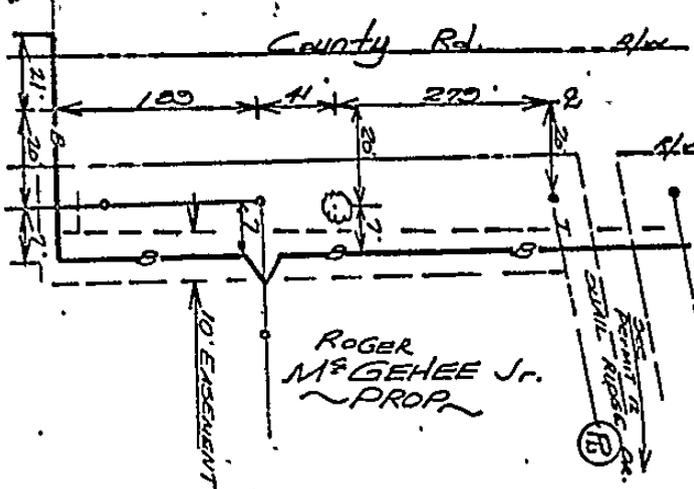
Attest: _____
 Corporate Officer

Name of Corporation
 By: _____
 Title:

Sandy McELROY

415

BOOK 143 PAGE 642



to NIA

Authority P-92577R classification 94-5C

Area MISSISSIPPI

Approved REED

Title DISTRICT ENGINEER

The property is bounded where the line enters and leaves this property by the property of: COUNTY RD on the WEST and COUNTY RD on the NORTH

The poles (or stakes) have the following identification: NIA

Exchange Line MADISON tributary to (Exchange)

Post Office Address 415

Post Office 10

Exchange Line MADISON

Line None (Name)

of McGEHEE, J.

FORM 6416 SC MARCH, 1973

RIGHT-OF-WAY EASEMENT

In consideration of the sum of money hereinafter set out and other good and valuable consideration, the adequacy and receipt of which is hereby acknowledged from the South Central Bell Telephone Company, the undersigned, owner(s) of the premises described below, do hereby grant to the South Central Bell Telephone Company, its licenses, agents, successors, assigns, and allied and associated companies, a right of way easement to construct, operate, maintain, add or remove such lines or systems of communications or related services as the grantee may require, consisting of:

- (1) poles, guys, anchors, aerial cables and wires;
- (2) Buried cables and wires, cable terminals, markers, splicing boxes and pedestals;
- (3) Conduits, manholes, markers, underground cables and wires;
- (4) and other amplifiers, boxes, appurtenances or devices

upon over and under a strip of land 10 feet wide across the following lands in MADISON County, State of Miss generally described as follows: SAID STRIP BEING LOCATED ADJACENT & PARALLEL TO COUNTY RD. AS SHOWN IN ABOVE SKETCH, BEING IN SEC 18 T8N R2E

and, to the fullest extent the undersigned has the power to grant, if at all, over, along and under the roads, streets, or highways adjoining or through said property.

The following rights are also granted: to allow any other person or company to attach wires or lay cable or conduit within the right of way for communications or electric power transmission or distribution; ingress and egress to said premises at all times; to clear the land and keep it cleared of all trees, undergrowth or other obstructions within the easement area; to trim and cut and keep trimmed and cut all dead, weak, leaning or dangerous trees or limbs outside of the easement area which might interfere with or fall upon the lines or systems of communications or power transmission or distribution.

The receipt of ONE and 00 /100 Dollars (\$1.00) is hereby acknowledged by the undersigned.

To have and to hold the above granted easement unto South Central Bell Telephone Company, its successors and assigns forever.

IN WITNESS WHEREOF, the undersigned has signed and sealed this document on Nov 1, 1976 caused this instrument to be executed by its duly authorized agent

Signed, sealed and delivered in the presence of:

Witness W. R. Sheehan

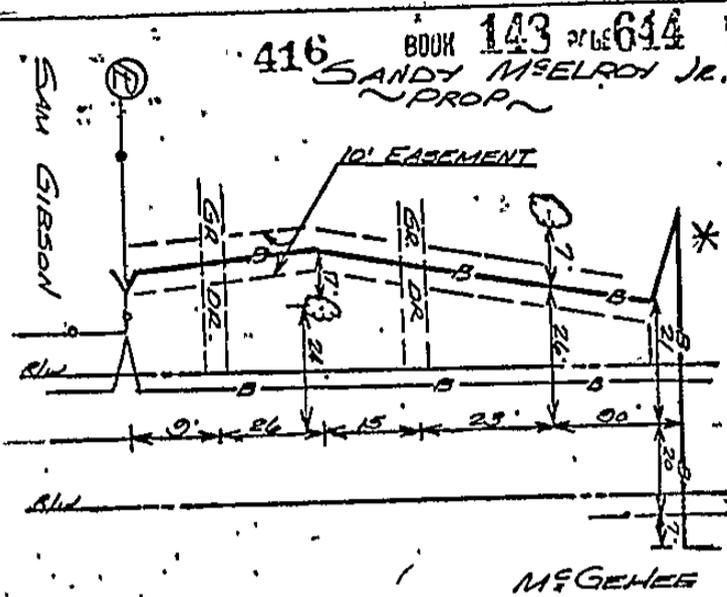
Sandy McElroy L.S.
Personal L.S.

Name of Corporation

Attest: Corporate Officer

By: Title:

8



Name and Post Office Address of Grantor: SANDY McELROY JR., ADDISON, MS.
 Toll Line Name: ADDISON, MS.
 Exchange Line: MADISON (Exchange)
 The property is bounded where the line enters and leaves this property by the property of: SAM GIBSON on the SOUTH COUNTY ROAD on the SOUTH Identification: N/A
 Authority: P-92577R classification: Q45C
 Area: UNASSIGNED
 Approved: G. E. WOOD
 Title: DISTRICT ENGINEER NORTH

9
10

RIGHT-OF-WAY EASEMENT

FORM 8416 SC
MARCH, 1973

In consideration of the sum of money hereinafter set out and other good and valuable consideration, the adequacy and receipt of which is hereby acknowledged from the South Central Bell Telephone Company, the undersigned, owner(s) of the premises described below, do hereby grant to the South Central Bell Telephone Company, its licenses, agents, successors, assigns, and allied and associated companies, a right of way easement to construct, operate, maintain, add or remove such lines or systems of communications or related services as the grantee may require, consisting of:

- (1) poles, guys, anchors, aerial cables and wires;
- (2) Buried cables and wires, cable terminals, markers, splicing boxes and pedestals;
- (3) Conduits, manholes, markers, underground cables and wires;
- (4) and other amplifiers, boxes, appurtenances or devices

upon over and under a strip of land 10 feet wide across the following lands in MADISON County, State of MISS generally described as follows: SAID STRIP BEING LOCATED ADJACENT AND PARALLEL TO COUNTY RD. AS SHOWN IN ABOVE SKETCH, BEING IN SEC 13 T8N R2E

and, to the fullest extent the undersigned has the power to grant, if at all, over, along and under the roads, streets, or highways adjoining or through said property.

The following rights are also granted: to allow any other person or company to attach wires or lay cable or conduit within the right of way for communications or electric power transmission or distributor ingress and egress to said premises at all times; to clear the land and keep it cleared of all trees, undergrowth or other obstructions within the easement area; to trim and cut and keep trimmed and cut all dead, weak, leaning or dangerous trees or limbs outside of the easement area which might interfere with or fall upon the lines or systems of communications or power transmission or distribution.

The receipt of NINE and SEVENTY-EIGHT /100 Dollars (\$9.78) is hereby acknowledged by the undersigned.

To have and to hold the above granted easement unto South Central Bell Telephone Company, its successors and assigns forever.

IN WITNESS WHEREOF, the undersigned has signed and sealed this document on Nov. 2, 1976 caused this instrument to be executed by its duly authorized agent

Signed, sealed and delivered in the presence of:

Witness: W. R. Shenton

SANDY McELROY JR. L.S.

Sandy McElroy Jr. L.S.

Name of Corporation

Attest: Corporate Officer

By: Title:

417

INDEX BOOK 418 PAGE 646

SEE ATTACHED SKETCH

8-10

Name and Post Office Address of Grantor SAM GIBSON RT 1 Box 84 MADISON, MS

Line MADISON, MS (Name)

Exchange Line MADISON (Exchange)

tributary to

The property is bounded where the line enters and leaves this property by the property of:

JACKSON on the SOUTH

SANDY McELROY on the NORTH

The poles (or stakes) have the following Identification: N/A

to N/A

Authority P. 275778 classification 945C

Area MISSISSIPPI

Approved R. S. L. L. L.

Title DISTRICT ENGINEER NORTH

FORM 8416 SC MARCH, 1973

RIGHT-OF-WAY EASEMENT

In consideration of the sum of money hereinafter set out and other good and valuable consideration, the adequacy and receipt of which is hereby acknowledged from the South Central Bell Telephone Company, the undersigned, owner(s) of the premises described below, do hereby grant to the South Central Bell Telephone Company, its licenses, agents, successors, assigns, and allied and associated companies, a right of way easement to construct, operate, maintain, add or remove such lines or systems of communications or related services as the grantee may require, consisting of:

- (1) poles, guys, anchors, aerial cables and wires;
- (2) Buried cables and wires, cable terminals, markers, splicing boxes and pedestals;
- (3) Conduits, manholes, markers, underground cables and wires;
- (4) and other amplifiers, boxes, appurtenances or devices

upon over and under a strip of land 10 feet wide across the following lands in MADISON County, State of MISS. generally described as follows: SAID STRIP BEING LOCATED ADJACENT & PARALLEL TO COUNTY RD. AS SHOWN IN ATTACHED SKETCH, BEING IN SEC 19 T8N R2E

and, to the fullest extent the undersigned has the power to grant, if at all, over, along and under the roads, streets, or highways adjoining or through said property.

The following rights are also granted: to allow any other person or company to attach wires or lay cable or conduit within the right of way for communications or electric power transmission or distribution; ingress and egress to said premises at all times; to clear the land and keep it cleared of all trees, undergrowth or other obstructions within the easement area; to trim and cut and keep trimmed and cut all dead, weak, leaning or dangerous trees or limbs outside of the easement area which might interfere with or fall upon the lines or systems of communications or power transmission or distribution.

The receipt of ONE HUNDRED THIRTY AND FOUR /100 Dollars (\$113.04) is hereby acknowledged by the undersigned.

To have and to hold the above granted easement unto South Central Bell Telephone Company, its successors and assigns forever.

IN WITNESS WHEREOF, the undersigned has signed and sealed this document on Nov 2, 1976 caused this instrument to be executed by its duly authorized agent

Signed, sealed and delivered in the presence of:

Witness W. R. Shenton

SAM GIBSON L.S.

Sam Gibson's

Name of Corporation

Attest: Corporate Officer

By: Title:

BOOK 143 PAGE 648

STATE OF MISSISSIPPI

COUNTY OF MADISON

Personally appeared before me, the undersigned authority in and for said county and state, the within named W. R. THORNTON, one of the subscribing witnesses to the foregoing instrument, who being first duly sworn, deposeth and saith that he saw the above-named

_____ and SAM GIBSON

whose names are subscribed thereto, sign and deliver the same to South Central Bell Telephone Company, a corporation; and that he, this affiant, subscribed his name as a witness thereto in the presence of said

_____ and SAM GIBSON

W. R. Shanton

Sworn to and subscribed before me on this 3rd day of

February, 1977



Billy V. Cooper, Chancery Clerk
Notary Public
By V. R. Snyder D.C.

STATE OF MISSISSIPPI, County of Madison:

I, Billy V. Cooper, Clerk of the Chancery Court of said County, certify that the within instrument was filed for record in my office this 3 day of February, 1977, at 4:15 o'clock P.M., and was duly recorded on the 8 day of February, 1977, Book No. 143 on Page 648 in my office.

Witness my hand and seal of office, this the 8 of February, 1977.

BILLY V. COOPER, Clerk

By [Signature] D.C.

FOR AND IN CONSIDERATION of the sum of TEN AND NO/100 (\$10.00) DOLLARS, cash in hand paid, and other good and valuable considerations, the receipt and sufficiency of all of which is hereby acknowledged, the undersigned, CENTENNIAL HOMES, INC., a corporation, acting by and through its duly authorized officer, does hereby sell, convey and warrant unto HERBERT M. SMITH and wife, JANET A. SMITH, as joint tenants with the full right of survivorship and not as tenants in common, the following described land and property lying and being situated in Madison County, State of Mississippi, more particularly described as follows, to-wit:

Lot 5, Northwood Subdivision, Part II, according to a map or plat thereof which is on file and of record in the office of the Chancery Clerk of Madison County, at Canton, Mississippi, in Plat Book 6, page 7, reference to which is hereby made in aid of and as a part of this description.

The warranty of this conveyance is subject to those certain protective covenants recorded in Book 417, page 756 of the records in the office of the Chancery Clerk of Madison County, at Canton, Mississippi.

The warranty of this conveyance is further subject to easements shown on the plat of the subdivision.

It is understood and agreed that the taxes for the current year have been pro rated as of this date on an estimated basis. When said taxes are actually determined, if the pro ration as of this date is incorrect, then the grantor agrees to pay to grantees, or their assigns, any deficiency on an actual pro ration, and likewise, the grantees agree to pay to grantor, or assigns, any amount over paid by it or them.

WITNESS the signature of Centennial Homes, Inc., by its duly authorized officer, this the 3rd day of February, 1977.

CENTENNIAL HOMES, INC.

BY Robert Child
PRESIDENT

STATE OF MISSISSIPPI
COUNTY OF HINDS

Personally came and appeared before me, the undersigned

authority in and for the jurisdiction aforesaid, the within named ROBERT FIELD, who acknowledged to me that he is President of Centennial Homes, Inc., a corporation, and that for and on behalf of said corporation and as its act and deed, he signed, sealed and delivered the above and foregoing instrument of writing on the day and in the year therein mentioned, he being first duly authorized so to do.



Given under my hand and seal of office, this the 3rd day of February, 1977.

Cecil E. Shind
NOTARY PUBLIC

My commission expires:


1-4-78



STATE OF MISSISSIPPI, County of Madison:
Billy V. Cooper, Clerk of the Chancery Court of said County, certify that the within instrument was filed for record in my office this 4 day of February, 1977, at 9:00 o'clock A.M., and was duly recorded on the 8 day of February, 1977 Book No. 143 on Page 649 in my office.
Witness my hand and seal of office, this the 8 of February, 1977

BILLY V. COOPER, Clerk

By *[Signature]* D.C.



SEE ATTACHED SHEETS
(TWO LOCATIONS)

500.00

North

Name and Post Office Address of Grantor: WARD ANDERSON SR.
1215 N. 1ST ST.
CANTON MISSISSIPPI

Line (Name): CANTON
 Exchange Line (Name): CANTON
 Toll Line (Name): CANTON
 Exchange Line (Name): CANTON
 Toll Line (Name): CANTON

The Property is bounded where the line enters and leaves this property by the property of:
WALTER JOHNSON the NORTH
and SEE STEAKON the NORTH
 The poles (or stakes) have the following identification: N/A
 to: N/A
 Authority: MISSISSIPPI
 Area: MISSISSIPPI
 Approved: OSCAR A. [Signature]
 Title: DISTRICT ENGINEER
NORTH

FORM 6416 80 NOV. 1968

RIGHT-OF-WAY EASEMENT

In consideration of the sum of money hereinafter set out and other good and valuable consideration, the adequacy and receipt of which is hereby acknowledged from the South Central Bell Telephone Company, the undersigned, owner(s) of the premises described below, do hereby grant to the South Central Bell Telephone Company, its licensees, agents, successors, assigns, and allied and associated companies, a right of way easement to construct, operate, maintain, add or remove such lines or systems of communications or related services as the grantee may require, consisting of:

- (1) poles, guys; anchors, aerial cables and wires;
- (2) Buried cables and wires, cable terminals, markers, splicing boxes and pedestals,
- (3) Conduits, manholes, markers, underground cables and wires;
- (4) and other amplifiers, boxes, appurtenances or devices

upon over and under a strip of land 10 feet wide across the following lands in MADISON County, State of MISSISSIPPI generally described as follows:

(SEE ATTACHED SHEETS)

and, to the fullest extent the undersigned has the power to grant, if at all, over, along and under the roads, streets or highways adjoining or through said property.

The following rights are also granted: to allow any other person or company to attach wires or lay cable or conduit within the right of way for communications or electric power transmission or distribution; ingress and egress to said premises at all times; to clear the land and keep it cleared of all trees, undergrowth or other obstructions within the easement area, to trim and cut and keep trimmed and cut all dead, weak, leaning or dangerous trees or limbs outside of the easement area which might interfere with or fall upon the lines or systems of communications or power transmission or distribution.

The receipt of FIVE HUNDRED and NONE /100 Dollars (500.00) is hereby acknowledged by the undersigned.

To have and to hold the above granted easement unto South Central Bell Telephone Company, its successors and assigns forever.

IN WITNESS WHEREOF, the undersigned has signed and sealed this document caused this instrument to be executed by its duly authorized agent

on 12-3, 1976

Signed, sealed and delivered in the presence of:

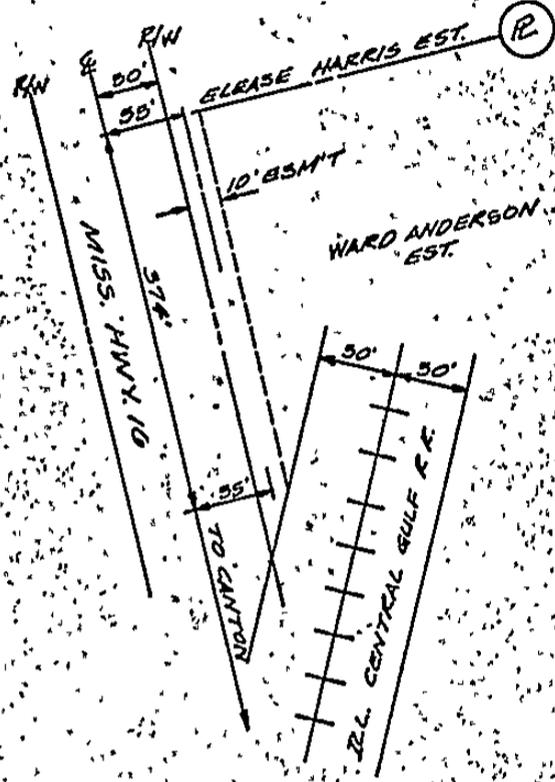
Cecil Jackson
Ward Anderson Sr.

Attest: Corporate Officer

WARD ANDERSON SR. ESTE
Virillion Anderson
Ward Anderson Sr.
Sular Anderson

6

BOOK 143 PAGE 653



BEGINNING AT THE SOUTH R SAID E OF 10' ESM'T LYING 55' EAST OF E MISS. HWY. 10 AND ON NORTH WEST RW LINE OF ILL. CENTRAL GULF R.R.; THENCE NORTH 374' TO A POINT 55' EAST OF E MISS HWY. 10 AND BEING THE NORTH R OF SAID 10' ESM'T. LYING IN SEC. 1 T3N R3E.

SEC. 7. T3N R3E

BOOK 143 PAGE 654

STATE OF MISSISSIPPI

COUNTY OF MADISON

Personally appeared before me, the undersigned authority
 in and for said county and state, the within named CECIL JACKSON
 one of the subscribing witnesses to the foregoing instrument, who being
 first duly sworn, deposeth and saith that he saw the above-named
WARD ANDERSON SR ^{ESTE} and LULAR ANDERSON, WARD ANDERSON JR.
VIRLILLIAN ANDERSON,
 whose names are subscribed thereto, sign and deliver the same to South
 Central Bell Telephone Company; a corporation; and that he, this affiant,
 subscribed his name as a witness thereto in the presence of said
LULAR ANDERSON
WARD ANDERSON and VIRLILLIAN ANDERSON.

Cecil Jackson

Sworn to and subscribed before me on this 4th day of

FEB, 1977.




Billy V. Cooper, Ch. Clerk
 Notary Public
By: [Signature]

STATE OF MISSISSIPPI, County of Madison:

Billy V. Cooper, Clerk of the Chancery Court of said County, certify that the within Instrument
 was filed for record in my office this 4 day of February, 1977, at 10:00 o'clock A.M.,
 and was duly recorded on the 8 day of February, 1977 Book No. 143 on Page 654
 in my office.

Witness my hand and seal of office, this the 8 of February, 1977.
 BILLY V. COOPER, Clerk

By [Signature] D. C.



8

Name and Post Office Address of Grantor G. M. CASE



436

Toll Line CANTON - YAZOO CITY

Exchange Line CANTON, MISS

The property is bounded where the line enters and leaves this property by the property of:

WIDE B. EDWARDS SR. on the NORTH SIDE SKETCH on the Identification: N/A

Authority P-92526 classification 945TC

Area MISSISSIPPI

Approved DISTRICT ENGINEER

Title NORTH

BOOK 143 FILE 655

SEE ATTACHED SHEET

967' = 193.40

FORM 8416 SC MARCH, 1973

RIGHT-OF-WAY EASEMENT

In consideration of the sum of money hereinafter set out and other good and valuable consideration, the adequacy and receipt of which is hereby acknowledged from the South Central Bell Telephone Company, the undersigned, owner(s) of the premises described below, do hereby grant to the South Central Bell Telephone Company, its licenses, agents, successors, assigns, and allied and associated companies; a right of way easement to construct, operate, maintain, add or remove such lines or systems of communications or related services as the grantee may require, consisting of:

- (1) poles, guys, anchors, aerial cables and wires;
- (2) Buried cables and wires, cable terminals, markers, splicing boxes and pedestals;
- (3) Conduits, manholes, markers, underground cables and wires;
- (4) and other amplifiers, boxes, appurtenances or devices

upon over and under a strip of land 10 feet wide across the following lands in MADISON County, State of MISS. generally described as follows:

and, to the fullest extent the undersigned has the power to grant, if at all, over, along and under the roads, streets, or highways adjoining or through said property.

The following rights are also granted: to allow any other person or company to attach wires or lay cable or conduit within the right of way for communications or electric power transmission or distribution; ingress and egress to said premises at all times, to clear the land and keep it cleared of all trees, undergrowth or other obstructions within the easement area; to trim and cut and keep trimmed and cut all dead, weak, leaning or dangerous trees or limbs outside of the easement area which might interfere with or fall upon the lines or systems of communications or power transmission or distribution.

The receipt of ONE HUNDRED DOLLAR THREE & 4/100 Dollars (\$123.40) is hereby acknowledged by the undersigned.

To have and to hold the above granted easement unto South Central Bell Telephone Company, its successors and assigns forever.

IN WITNESS WHEREOF, the undersigned has signed and sealed this document on 1-16-, 1977 caused this instrument to be executed by its duly authorized agent

Signed, sealed and delivered in the presence of: G. M. CASE L.S.

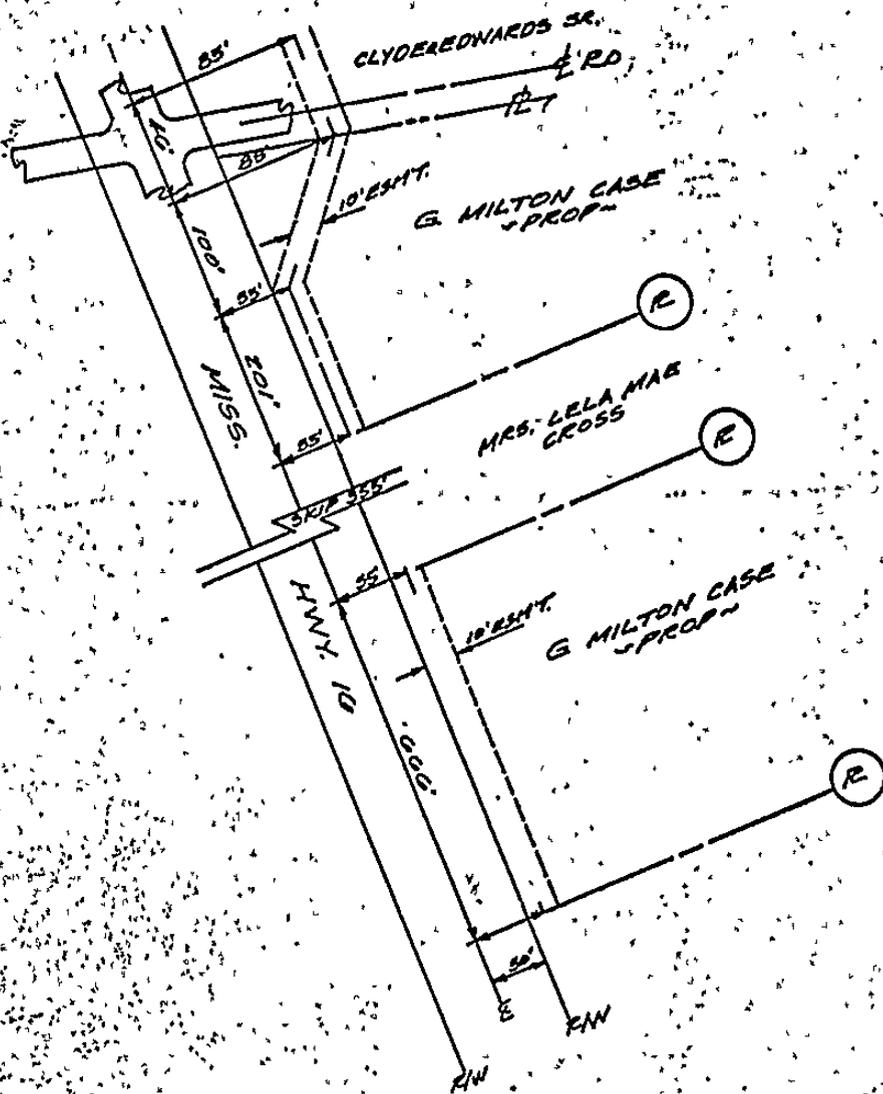
Witness [Signature] L.S.

Cecil Jackson Name of Corporation

Attest: Corporate Officer By: Title:

3

BOOK 143 PAGE 656



BEGINNING AT THE SOUTH R. THE SAID 10' ESM'T LYING 55' NORTH EAST OF E MISS. HWY. 16; THENCE NORTH 666' TO A POINT 55' NORTH EAST OF E MISS HWY 16 AND BEING THE NORTH R. OF SAID 10' EASEMENT LYING IN SEC. 7 T9N R3E . SKIP 355' BEGINNING AT THE SOUTH R. THE E. OF SAID 10' ESM'T. LYING 55' NORTH EAST OF E MISS. HWY. 16; THENCE NORTH 201' TO A POINT 55' NORTH EAST OF E MISS. HWY. 16; THENCE NORTH 100' TO A POINT 25' NORTH EAST OF E MISS. HWY. 16 AND BEING NORTH R. OF SAID 10' ESM'T. AND THE SOUTH SIDE OF PUBLIC ROAD.

STATE OF MISSISSIPPI

COUNTY OF MADISON

Personally appeared before me, the undersigned authority in and for said county and state, the within named CECIL JACKSON one of the subscribing witnesses to the foregoing instrument, who being first duly sworn, deposeth and saith that he saw the above-named G. M. CASE and _____

whose names are subscribed thereto, sign and deliver the same to South Central Bell Telephone Company, a corporation; and that he, this affiant, subscribed his name as a witness thereto in the presence of said G. M. CASE and _____

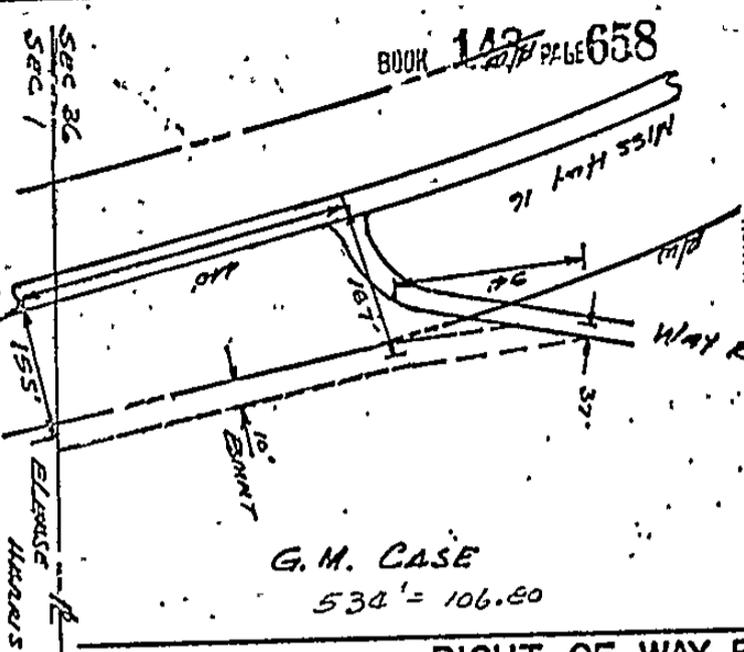
Cecil Jackson



to and subscribed before me on this 4th day of _____, 1927.

Billy V. Cooper Notary Public
By Shashley, D.C.

STATE OF MISSISSIPPI, County of Madison:
I, Billy V. Cooper, Clerk of the Chancery Court of said County, certify that the within instrument was filed for record in my office this 4 day of February, 1927, at 10:00 o'clock AM, and was duly recorded on the 8 day of February, 1927, Book No. 148 on Page 655 to my office.
Witness my hand and seal of office, this the 8 of February, 1927.
BILLY V. COOPER, Clerk
By Shashley, D.C.



Name and Post Office Address of Grantor: G.M. CASE

Toll Line: CAURON - 11300 CNT

Exchange Line: CAURON

The property is bounded where the line enters and leaves this property by the property of: ELBERT HANES on the SOUTH

The poles (or stakes) have the following Identification: WAY RD

Title: DISTRICT ENGINEER

Authority: P. 92526 classification: 945TC

Area: MISSISSIPPI

Approved: N/A

FORM 2419 SC
MARCH, 1973

RIGHT-OF-WAY EASEMENT

In consideration of the sum of money hereinafter set out and other good and valuable consideration, the adequacy and receipt of which is hereby acknowledged from the South Central Bell Telephone Company, the undersigned, owner(s) of the premises described below, do hereby grant to the South Central Bell Telephone Company, its licenses, agents, successors, assigns, and allied and associated companies, a right of way easement to construct, operate, maintain, add or remove such lines or systems of communications or related services as the grantee may require, consisting of:

- (1) poles, guys, anchors, aerial cables and wires;
- (2) Burled cables and wires, cable terminals, markers, splicing boxes and pedestals;
- (3) Conduits, manholes, markers, underground cables and wires;
- (4) and other amplifiers, boxes, appurtenances or devices

upon over and under a strip of land 10 foot wide across the following lands in MADISON County, State of MISS generally described as follows: BEGINNING AT THE SOUTH LINE SEC 36 T10N R20E THE E. OF SAID 10' BENT, LYING 165' EAST OF Q. CORNER HWY 16; THRU A NORTH SOUTHWAY AND TO A POINT 107' EAST OF Q. HWY 16; THENCE NORTH 94' TO A POINT 37' EAST OF E. OF WAY RD. AND BEING IN SE COR. S01/4 S01/4 SEC 36 T10N R20E and, to the fullest extent the undersigned has the power to grant, if at all, over, along and under the roads, streets, or highways adjoining or through said property.

The following rights are also granted: to allow any other person or company to attach wires or lay cable or conduit within the right of way for communications or electric power transmission or distribution; ingress and egress to said premises at all times; to clear the land and keep it cleared of all trees, undergrowth or other obstructions within the easement area; to trim and cut and keep trimmed and cut all dead, weak, leaning or dangerous trees or limbs outside of the easement area which might interfere with or fall upon the lines or systems of communications or power transmission or distribution.

The receipt of ONE HUNDRED SIX AND 80/100 Dollars (\$106.00) is hereby acknowledged by the undersigned.

To have and to hold the above granted easement unto South Central Bell Telephone Company, its successors and assigns forever.

IN WITNESS WHEREOF, the undersigned has signed and sealed this document on 2-4, 1977. signed and sealed this document Scussed this instrument to be executed by its duly authorized agent

Signed, sealed and delivered in the presence of: G.M. CASE L.S.
 Witness: [Signature] L.S.
[Signature]
 Name of Corporation

Attest: _____ By: _____
 Corporate Officer Title:

BOOK 123 of 659

STATE OF MISSISSIPPI

COUNTY OF MADISON

Personally appeared before me, the undersigned authority in and for said county and state, the within named CECIL JACKSON, one of the subscribing witnesses to the foregoing instrument, who being first duly sworn, deposed and saith that he saw the above-named G. M. CASE and _____ whose names are subscribed thereto, sign and deliver the same to South Central Bell Telephone Company, a corporation; and that he, this affiant, subscribed his name as a witness thereto in the presence of said

G. M. CASE and _____

Cecil Jackson

Sworn to and subscribed before me on this 4th day of FEB, 1927



Billy V. Cooper Ch. Clerk
Notary Public

W. H. Haskins D.C.

STATE OF MISSISSIPPI, County of Madison:
I, Billy V. Cooper, Clerk of the Chancery Court of said County, certify that the within instrument was filed for record in my office this 4 day of February, 1927 at 10:00 o'clock A.
and was duly recorded on the 8 day of February, 1927 Book No. 148 on Page 658
in my office.
Witness my hand and seal of office, this the 8 of February, 1927.
By BILLY V. COOPER, Clerk
W. H. Haskins, D. C.

BOOK 148 PAGE 660

SEE ATTACHED SHEET

1740' = 348.00

Name and Post Office Address of Grantor JOSEPH N. COLE

438

Line CANTON - MADISON CIR

Exchange Line CANTON (Exchange) MISS tributary to

The property is bounded where the line enters and leaves this property by the property of: SEYMOUR STREET on the N-W MISS HWY 16 on the S-E

The poles (or stakes) have the following identification: N/A
Authority P. GRESER classification 945 TRC
Area MISSISSIPPI
Approved R. S. COLE
Title DISTRICT ENGINEER
NORTH

RIGHT-OF-WAY EASEMENT

FORM 8-16 SC MARCH, 1973

In consideration of the sum of money hereinafter set out and other good and valuable consideration, the adequacy and receipt of which is hereby acknowledged from the South Central Bell Telephone Company, the undersigned, owner(s) of the premises described below, do hereby grant to the South Central Bell Telephone Company, its licenses, agents, successors, assigns, and allied and associated companies, a right of way easement to construct, operate, maintain, add or remove such lines or systems of communications or related services as the grantee may require, consisting of:

- (1) poles, guys, anchors, aerial cables and wires;
- (2) Buried cables and wires, cable terminals, markers, splicing boxes and pedestals;
- (3) Conduits, manholes, markers, underground cables and wires;
- (4) and other amplifiers, boxes, appurtenances or devices

upon over and under a strip of land 10 feet wide across the following lands in MADISON County, State of MISS. generally described as follows:

(SEE ATTACHED SHEET)

and, to the fullest extent the undersigned has the power to grant, if at all, over, along and under the roads, streets, or highways adjoining or through said property.

The following rights are also granted: to allow any other person or company to attach wires or lay cable or conduit within the right of way for communications or electric power transmission or distribution; ingress and egress to said premises at all times; to clear the land and keep it cleared of all trees, undergrowth or other obstructions within the easement area; to trim and cut and keep trimmed and cut all dead, weak, leaning or dangerous trees or limbs outside of the easement area which might interfere with or fall upon the lines or systems of communications or power transmission or distribution.

The receipt of THREE HUNDRED and FORTY EIGHT + 1/100 Dollars (\$348.00) is hereby acknowledged by the undersigned.

To have and to hold the above granted easement unto South Central Bell Telephone Company, its successors and assigns forever.

IN WITNESS WHEREOF, the undersigned has signed and sealed this document caused this instrument to be executed by its duly authorized agent on JAN 5, 1977

Signed, sealed and delivered in the presence of:

JOSEPH N. COLE L.S.

Witness

Joseph N. Cole L.S.

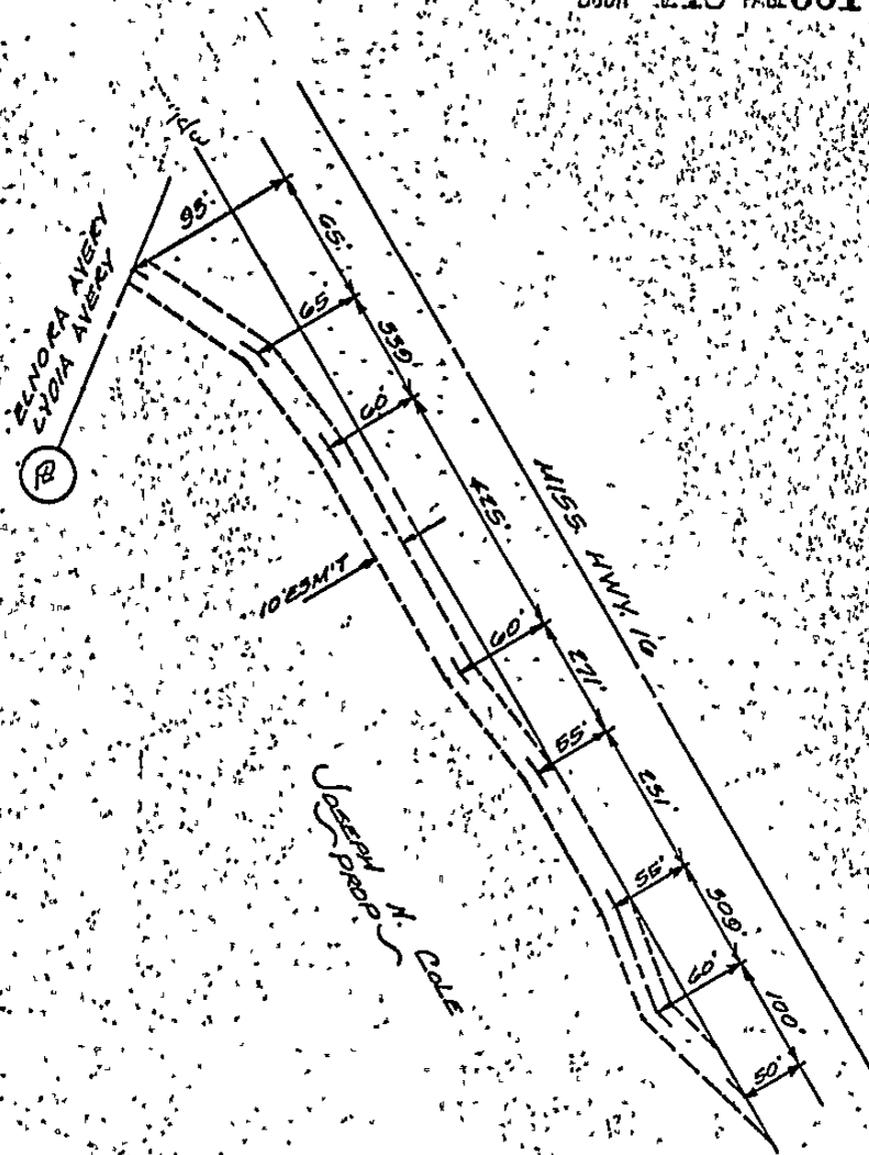
Cecil Jackson

Name of Corporation

Attest: Cynthia Lewis
Corporate Officer NOTARY

By: _____ Title: _____

My Commission Expires March 27, 1977.



BEGINNING AT THE WEST R. E. OF SAID 10' ESM'T. LYING 93' SOUTH WEST OF E. MISS. HWY. 16; THENCE SOUTH EAST 65' TO A POINT 65' SOUTH WEST OF E. OF MISS. HWY. 16; THENCE SOUTH EAST, 339' TO A POINT 60' SOUTH WEST OF E. MISS. HWY. 16; THENCE SOUTH EAST, 425' TO A POINT 60' SOUTH WEST OF E. MISS. HWY. 16; THENCE SOUTH EAST, 271' TO A POINT 55' SOUTH WEST OF E. MISS. HWY. 16; THENCE SOUTH EAST 251' TO A POINT 65' SOUTH WEST OF E. MISS. HWY. 16; THENCE SOUTH EAST 309' TO A POINT 60' SOUTH WEST OF E. MISS. HWY. 16; THENCE SOUTH EAST 100' TO A POINT 60' FROM E. MISS. HWY. 16 AND LYING IN. SEC. 36 TION R2E.

STATE OF MISSISSIPPI

COUNTY OF MADISON

Personally appeared before me, the undersigned authority in and for said county and state, the within named CECIL JACKSON, one of the subscribing witnesses to the foregoing instrument, who being first duly sworn, deposes and saith that he saw the above-named JOSEPH N. COLE and _____ whose names are subscribed thereto, sign and deliver the same to South Central Bell Telephone Company, a corporation; and that he, this affiant, subscribed his name as a witness thereto in the presence of said JOSEPH N. COLE and _____


Cecil Jackson

Sworn to and subscribed before me on this 4th day of FEB, 1977



Billy V. Cooper, Clerk
Notary Public
By: [Signature]

STATE OF MISSISSIPPI, County of Madison:
I, Billy V. Cooper, Clerk of the Chancery Court of said County, certify that the within instrument was filed for record in my office this 4 day of February, 1977, at 10:00 o'clock A.M., and was duly recorded on the 8 day of February, 1977, Book No. 143 on Page 662 in my office.



Witness my hand and seal of office, this the 8 of February, 1977.
BILLY V. COOPER, Clerk
By [Signature] D. C.



BOOK 143 P/6663

SEE ATTACHED SHEET

341 = 100.00
YD.

Name and Post Office Address of Grantor LELA MAE CROSS 39

WABOL MISS

Line CANTON-YAZOO CITY (Name)

Exchange Line CANTON, MISS. (Exchange)

tributary to

The property is bounded where the line enters and leaves this property by the property of: GAILTON CASE on the NORTH and GAILTON CASE on the SOUTH

The poles (or stakes) have the following identification: N/A

to N/A

Authority REGSEC classification 9457C

Area MISS.

Approved RS. CO. OR

Title DISTRICT ENG. NORTH

RIGHT-OF-WAY EASEMENT

FORM 8416 SC
MARCH, 1973

In consideration of the sum of money hereinafter set out and other good and valuable consideration, the adequacy and receipt of which is hereby acknowledged from the South Central Bell Telephone Company, the undersigned, owner(s) of the premises described below, do hereby grant to the South Central Bell Telephone Company, its licenses, agents, successors, assigns, and allied and associated companies, a right of way easement to construct, operate, maintain, add or remove such lines or systems of communications or related services as the grantee may require, consisting of:

- (1) poles, guys, anchors, aerial cables and wires;
- (2) Buried cables and wires, cable terminals, markers, splicing boxes and pedestals;
- (3) Conduits, manholes, markers, underground cables and wires;
- (4) and other amplifiers, boxes, appurtenances or devices

upon over and under a strip of land 10 feet wide across the following lands in MADISON County, State of MISS. generally described as follows:

(SEE ATTACHED SHEET)

and, to the fullest extent the undersigned has the power to grant, if at all, over, along and under the roads, streets, or highways adjoining or through said property.

The following rights are also granted: to allow any other person or company to attach wires or lay cable or conduit within the right of way for communications or electric power transmission or distributor ingress and egress to said premises at all times; to clear the land and keep it cleared of all trees, undergrowth or other obstructions within the easement area; to trim and cut and keep trimmed and cut all dead, weak, leaning or dangerous trees or limbs outside of the easement area which might interfere with or fall upon the lines or systems of communications or power transmission or distribution.

The receipt of ONE HUNDRED & NO/100 Dollars (\$100.00) is hereby acknowledged by the undersigned.

To have and to hold the above granted easement unto South Central Bell Telephone Company, its successors and assigns forever.

IN WITNESS WHEREOF, the undersigned has signed and sealed this document on 1-6, 1977 caused this instrument to be executed by its duly authorized agent

Signed, sealed and delivered in the presence of: LELA MAE CROSS L.S.

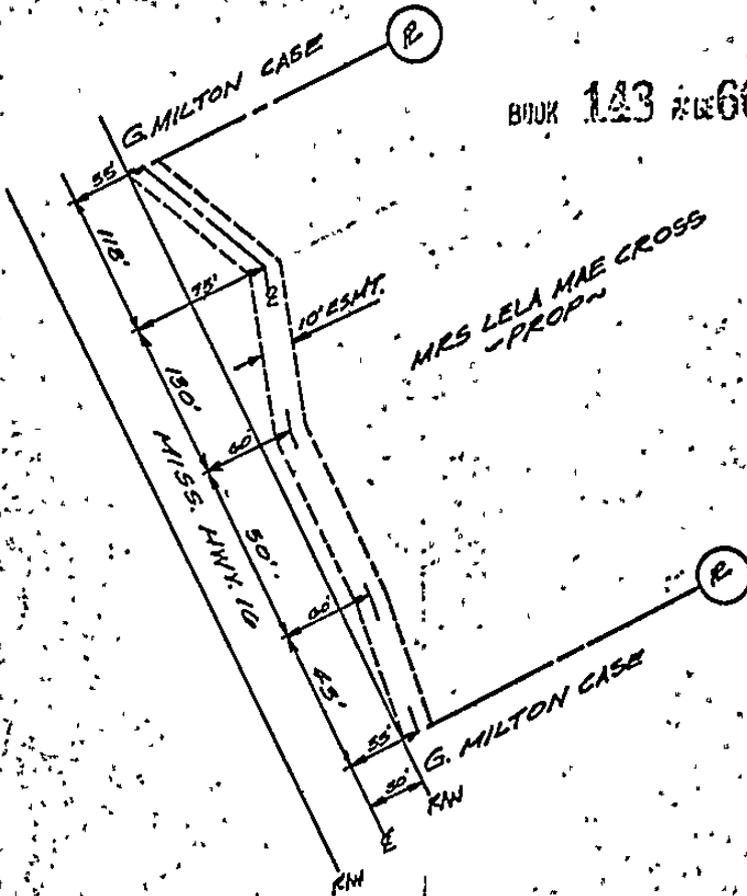
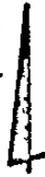
Witness Mrs. Lela Mae Cross L.S.

Renee Jackson Name of Corporation

Attest: Mrs. Ruth H. Maghee By: _____ Title: _____



BOOK 143 PAGE 664



BEGINNING AT THE SOUTH R THE E OF SAID 10' ESM'T. LYING 55' NORTH EAST OF E MISS. HWY. 16; THENCE NORTH 43' TO A POINT 60' NORTH EAST OF E MISS HWY 16; THENCE NORTH 50' TO A POINT 60' NORTH EAST E MISS HWY 16; THENCE NORTH 150' TO A POINT 75' NORTH EAST E MISS. HWY. 16; THENCE NORTH 118' TO A POINT 55' NORTH EAST E MISS. HWY. 16 AND BEING THE NORTH R OF SAID 10' ESM'T. AND LYING IN W 1/2 OF NE 1/4 OF SW 1/4, SEC. 7 T8N R5E.

BOOK 143 PAGE 665

STATE OF MISSISSIPPI

COUNTY OF MADISON

Personally appeared before me, the undersigned authority in and for said county and state, the within named CECIL JACKSON, one of the subscribing witnesses to the foregoing instrument, who being first duly sworn, deposeth and saith that he saw the above-named LELA MAE CROSS and _____ whose names are subscribed thereto, sign and deliver the same to South Central Bell Telephone Company, a corporation; and that he, this affiant, subscribed his name as a witness thereto in the presence of said LELA MAE CROSS and _____

Cecil Jackson

Sworn to and subscribed before me on this 4th day of FEB, 1977



Billy V. Cooper
Notary Public
by Shelley D.C.

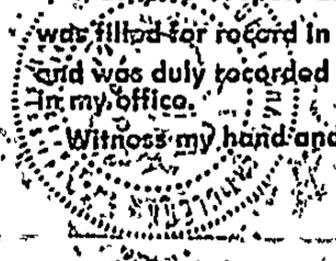
STATE OF MISSISSIPPI, County of Madison:

I, Billy V. Cooper, Clerk of the Chancery Court of said County, certify that the within instrument was filed for record in my office this 4 day of February, 1977, at 10:00 o'clock a. M., and was duly recorded on the 8 day of February, 1977, Book No. 143 on Page 665 in my office.

Witness my hand and seal of office, this the 8 of February, 1977.

BILLY V. COOPER, Clerk

By Shelley, D. C.



15

Name and Post Office Address of Grantor VALETA V. DUNIGAN
2711 CANTON MISSISSIPPI

Toll Line CANTON - VADOO CITY
(Name)

Exchange Line CANTON MISS
or (Exchange)
tributary to

The property is bounded where the line enters and leaves this property by the property of: THOMAS L. JAMES on the NORTH side of MISSISSIPPI on the SOUTH side of MISSISSIPPI. The poles (or stakes) have the following identification: N/A

Authority P 92526 classification 955R

Area MISSISSIPPI

Approved R E LADD

Title DISTRICT ENGINEER
NORTH

BOOK 143 PAGE 666

SEE ATTACHED SHEET

123' = 40.00'

FORM 8416 SC
MARCH, 1973

RIGHT-OF-WAY EASEMENT

In consideration of the sum of money hereinafter set out and other good and valuable consideration, the adequacy and receipt of which is hereby acknowledged from the South Central Bell Telephone Company, the undersigned, owner(s) of the premises described below, do hereby grant to the South Central Bell Telephone Company, its licenses, agents, successors, assigns, and allied and associated companies, a right of way easement to construct, operate, maintain, add or remove such lines or systems of communications or related services as the grantee may require, consisting of:

- (1) poles, guys, anchors, aerial cables and wires;
- (2) Buried cables and wires, cable terminals, markers, splicing boxes and pedestals;
- (3) Conduits, manholes, markers, underground cables and wires;
- (4) and other amplifiers, boxes, appurtenances or devices

upon over and under a strip of land 10 feet wide across the following lands in MADISON County, State of MISS. generally described as follows:

(SEE ATTACHED SHEET)

and, to the fullest extent the undersigned has the power to grant, if at all, over, along and under the roads, streets, or highways adjoining or through said property.

The following rights are also granted: to allow any other person or company to attach wires or lay cable or conduit within the right of way for communications or electric power transmission or distribution; ingress and egress to said premises at all times; to clear the land and keep it cleared of all trees, undergrowth or other obstructions within the easement area; to trim and cut and keep trimmed and cut all dead, weak, leaning or dangerous trees or limbs outside of the easement area which might interfere with or fall upon the lines or systems of communications or power transmission or distribution.

* The receipt of Forty and NO /100 Dollars (\$40.00) is hereby acknowledged by the undersigned.

To have and to hold the above granted easement unto South Central Bell Telephone Company, its successors and assigns forever.

IN WITNESS WHEREOF, the undersigned VALETA V. DUNIGAN signed and sealed this document on 1-5, 1977 caused this instrument to be executed by its duly authorized agent

Signed, sealed and delivered in the presence of:

VALETA V. DUNIGAN L.S.

Witness
Cecil Jackson

Valeta V. Dunigan L.S.

Attest: _____
Corporate Officer

By: _____
Title:

BOOK 143 PAGE 668

STATE OF MISSISSIPPI

COUNTY OF MADISON

Personally appeared before me; the undersigned authority in and for said county and state, the within named CECIL JACKSON, one of the subscribing witnesses to the foregoing instrument, who being first duly sworn, depose and saith that he saw the above-named VELETA V. DUNIGAN and _____

whose names are subscribed thereto, sign and deliver the same to South Central Bell Telephone Company, a corporation; and that he, this affiant, subscribed his name as a witness thereto in the presence of said VELETA V. DUNIGAN and _____

Cecil Jackson



sworn to and subscribed before me on this 4th day of FEB, 1922

Billy V. Cooper, Ch. Clerk
Notary Public
By: [Signature]

STATE OF MISSISSIPPI, County of Madison:

I, Billy V. Cooper, Clerk of the Chancery Court of said County, certify that the within instrument was filed for record in my office this 4 day of February, 1922, at 10:00 clock A.M., and was duly recorded on the 8 day of February, 1922, Book No. 143 on Page 668 in my office.

Witness my hand and seal of office, this the 8 of February, 1922.
BILLY V. COOPER, Clerk
By [Signature] D. C.

SEE ATTACHED SHEET

160.00

Name and Post Office Address of Grantor: CLYDE EDWARDS SR.
PO BOX 2
CAIRO MISS
 Toll Line: CAIRO - Yazoo CITY
 Line (Name):
 or Exchange Line: CAIRO MISS
 tributary to (Exchange):
 The Property is bounded where the line enters and leaves this property by the property of:
W. Central on the North
and G.M. Case on the South
 The poles (or stakes) have the following identifications: N/A
 to: N/A
 Authority: MISSISSIPPI Classification: DISTRICT
 Area: MISSISSIPPI
 Approved: DISTRICT ENGINEER
 Title: DISTRICT ENGINEER
NOAH

441

RIGHT-OF-WAY EASEMENT

FORM 6416 26 NOV. 1948

In consideration of the sum of money hereinafter set out and other good and valuable consideration, the adequacy and receipt of which is hereby acknowledged from the South Central Bell Telephone Company, the undersigned, owner(s) of the premises described below, do hereby grant to the South Central Bell Telephone Company, its licensees, agents, successors, assigns, and allied and associated companies, a right of way easement to construct, operate, maintain, add or remove such lines or systems of communications or related services as the grantee may require, consisting of:

- (1) poles, guys, anchors, aerial cables and wires;
- (2) Buried cables and wires, cable terminals, markers, splicing boxes and pedestals;
- (3) Conduits, manholes, markers, underground cables and wires,
- (4) and other amplifiers, boxes, appurtenances or devices

upon over and under a strip of land 10 feet wide across the following lands in MARLESON County, State of MISS generally described as follows:

(SEE ATTACHED SHEETS)

and, to the fullest extent the undersigned has the power to grant, if at all, over, along and under the roads, streets or highways adjoining or through said property.

The following rights are also granted to allow any other person or company to attach wires or lay cable or conduit within the right of way for communications or electric power transmission or distribution, ingress and egress to said premises at all times; to clear the land and keep it cleared of all trees, undergrowth or other obstructions within the easement area; to trim and cut and keep trimmed and cut all dead, weak, leaning or dangerous trees or limbs outside of the easement area which might interfere with or fall upon the lines or systems of communications or power transmission or distribution.

The receipt of ONE HUNDRED SIXTY and NO /100 Dollars (\$160.00) is hereby acknowledged by the undersigned.

To have and to hold the above granted easement unto South Central Bell Telephone Company, its successors and assigns forever.

IN WITNESS WHEREOF, the undersigned has signed and sealed this document caused this instrument to be executed by its duly authorized agent

on 12-2, 1926

Signed, sealed and delivered in the presence of:

Craig Jackson
James A. Cook

Attest: _____
 Corporate Officer

CLYDE EDWARDS SR.

Clyde Edwards Sr.

Name of Corporation

By: _____
 Title:

BOOK 143 Page 671

STATE OF MISSISSIPPI


COUNTY OF MADISON

Personally appeared before me, the undersigned authority
 in and for said county and state, the within named CECIL JACKSON
 one of the subscribing witnesses to the foregoing instrument, who being
 first duly sworn, depose and saith that he saw the above-named
CLYDE EDWARDS SR. and _____
 whose names are subscribed thereto, sign and deliver the same to South
 Central Bell Telephone Company, a corporation; and that he, this affiant,
 subscribed his name as a witness thereto in the presence of said
CLYDE EDWARDS SR. and _____

Cecil Jackson

Sworn to and subscribed before me on this 4th day of
Feb, 1977

Billy V. Cooper - Chancery Clerk
by n. Wright, D.C.



STATE OF MISSISSIPPI, County of Madison:

I, Billy V. Cooper, Clerk of the Chancery Court of said County, certify that the within instrument was filed for record in my office this 4 day of February, 1977, at 10:00 o'clock A.M., and was duly recorded on the 8 day of February, 1977, Book No. 143 on Page 669 in my office.

Witness my hand and seal of office, this the 8 of February, 1977

BILLY V. COOPER, Clerk

By [Signature] D. C.

BOOK 148 PAGE 672

2932 58.60

SEE ATTACHED SHEET

Name and Post Office Address of Grantor ELEASE HARRIS
27 S. EIGHTH
 442

Toll Line CANTON (Name) MAZOO COR
 or Exchange Line CANTON (Exchange) MISS

The property is bounded where the line enters and leaves this property by the property of:
MISS Unit 16 on the WEST
ROADS 1 WAVE on the SOUTH
 The poles (or stakes) have the following identification: N/A

to N/A
 Authority P 92526 Classification SYSTEM
 Area MISSISSIPPI
 Approved P E CLARK
 Title DISTRICT ENGINEER
NORTH

FORM 6416 SC MARCH, 1973

RIGHT-OF-WAY EASEMENT

In consideration of the sum of money hereinafter set out and other good and valuable consideration, the adequacy and receipt of which is hereby acknowledged from the South Central Bell Telephone Company, the undersigned, owner(s) of the premises described below, do hereby grant to the South Central Bell Telephone Company, its licenses, agents, successors, assigns, and allied and associated companies, a right of way easement to construct, operate, maintain, add or remove such lines or systems of communications or related services as the grantee may require, consisting of:

- (1) poles, guys, anchors, aerial cables and wires;
- (2) Buried cables and wires, cable terminals, markers, splicing boxes and pedestals;
- (3) Conduits, manholes, markers, underground cables and wires;
- (4) and other amplifiers, boxes, appurtenances or devices

upon over and under a strip of land 10 feet wide across the following lands in MADISON County, State of MISS generally described as follows:

(SEE ATTACHED SHEET)

and, to the fullest extent the undersigned has the power to grant, if at all, over, along and under the roads, streets, or highways adjoining or through said property.

The following rights are also granted: to allow any other person or company to attach wires or lay cable or conduit within the right of way for communications or electric power transmission or distribution; ingress and egress to said premises at all times; to clear the land and keep it cleared of all trees, undergrowth or other obstructions within the easement area; to trim and cut and keep trimmed and cut all dead, weak, leaning or dangerous trees or limbs outside of the easement area which might interfere with or fall upon the lines or systems of communications or power transmission or distribution.

The receipt of Fifty Eight and 69 100 Dollars (58.60) is hereby acknowledged by the undersigned.

To have and to hold the above granted easement unto South Central Bell Telephone Company, its successors and assigns forever.

IN WITNESS WHEREOF, the undersigned has signed and sealed this document on 1-8, 1977 caused this instrument to be executed by its duly authorized agent

Signed, sealed and delivered in the presence of:

Witness

Cecil Jackson

Attest:

Corporate Officer

ELEASE HARRIS L.S.
E. Lease Harris L.S.

Name of Corporation

By:

Title:

BOOK 143 of 674

STATE OF MISSISSIPPI

COUNTY OF MADISON

Personally appeared before me, the undersigned authority in and for said county and state, the within named CECIL JACKSON, one of the subscribing witnesses to the foregoing instrument, who being first duly sworn, deposed and saith that he saw the above-named ELEASE HARRIS and _____ whose names are subscribed thereto, sign and deliver the same to South Central Bell Telephone Company, a corporation; and that he, this affiant, subscribed his name as a witness thereto in the presence of said

ELEASE HARRIS and _____



Cecil Jackson

Sworn to and subscribed before me on this 4th day of FEB, 1927.

Billy V. Cooper Ch. Clerk
Notary Public
By: Shelley

STATE OF MISSISSIPPI, County of Madison:
I, Billy V. Cooper, Clerk of the Chancery Court of said County, certify that the within instrument was filed for record in my office this 4 day of February, 1927, at 10:00 o'clock A., and was duly recorded on the 8 day of February, 1927, Book No. 143 on Page 672 in my office.
Witness my hand and seal of office, this the 8 of February, 1927
BILLY V. COOPER, Clerk
By: Shelley D. C.

BOOK 143 PAGE 676

STATE OF MISSISSIPPI

COUNTY OF MADISON

Personally appeared before me, the undersigned authority in and for said county and state, the within named CECIL JACKSON, one of the subscribing witnesses to the foregoing instrument, who being first duly sworn, depose and saith that he saw the above-named

ELISE HARRIS and _____

whose names are subscribed thereto, sign and deliver the same to South Central Bell Telephone Company, a corporation; and that he, this affiant, subscribed his name as a witness thereto in the presence of said

ELISE HARRIS and _____

Cecil Jackson

Sworn to and subscribed before me on this 4th day of



FEB, 19 77

Billy V. Cooper Ch. Clerk
Notary Public

By: Shashun D.C.

STATE OF MISSISSIPPI, County of Madison:

Billy V. Cooper, Clerk of the Chancery Court of said County, certify that the within instrument was filed for record in my office this 4 day of February, 1977, at 10:00 o'clock A.M., and was duly recorded on the 8 day of February, 1977, Book No. 148 on Page 675 in my office.

Witness my hand and seal of office, this the 8 of February, 1977.

BILLY V. COOPER, Clerk

By Shashun D.C.



444

780
Pd

SEE ATTACHED SHEET

AK
PK

Name and Post Office Address of Grantor: PLEASE HARRIS
 Line: POSTAL - BOX 3008
 City: ANTWERP - MISSOURI
 Exchange Line: CANTON
 or (Name) (Exchange)
 The Property is bounded where the line enters and leaves this property by the property of: WISCONSIN
 and ADJACENT on the SOUTH and NORTH
 The poles (or stakes) have the following identification: N/A
 to: N/A
 Authority: Electric Classification 24572
 Area: 113515-5180
 Approved: R. E. Jackson
 Title: DISTRICT ENGINEER
NORTH

RIGHT-OF-WAY EASEMENT

FORM 6418 2C NOV. 1948

In consideration of the sum of money hereinafter set out and other good and valuable consideration, the adequacy and receipt of which is hereby acknowledged from the South Central Bell Telephone Company, the undersigned, owner(s) of the premises described below, do hereby grant to the South Central Bell Telephone Company, its licensees, agents, successors, assigns, and allied and associated companies, a right of way easement to construct, operate, maintain, add or remove such lines or systems of communications or related services as the grantee may require, consisting of:

- (1) poles, guys, anchors, aerial cables and wires;
- (2) buried cables and wires, cable terminals, markers, splicing boxes and pedestals;
- (3) conduits, manholes, markers, underground cables and wires,
- (4) and other amplifiers, boxes, appurtenances or devices

upon over and under a strip of land 10 feet wide across the following lands in MADISON County, State of MISS generally described as follows:

(SEE ATTACHED SHEET)

and, to the fullest extent the undersigned has the power to grant, if at all, over, along and under the roads, streets or highways adjoining or through said property.

The following rights are also granted to allow any other person or company to attach wires or lay cable or conduit within the right of way for communications or electric power transmission or distribution, ingress and egress to said premises at all times, to clear the land and keep it cleared of all trees, undergrowth or other obstructions within the easement area, to trim and cut and keep trimmed and cut all dead, weak, leaning or dangerous trees or limbs outside of the easement area which might interfere with or fall upon the lines or systems of communications or power transmission or distribution.

The receipt of Eighty and NO /100 Dollars (\$45) is hereby acknowledged by the undersigned.

To have and to hold the above granted easement unto South Central Bell Telephone Company, its successors and assigns forever.

IN WITNESS WHEREOF, the undersigned has signed and sealed this document caused this instrument to be executed by its duly authorized agent on 12-9, 1926

Signed, sealed and delivered in the presence of:

Witness
Ressie Jackson

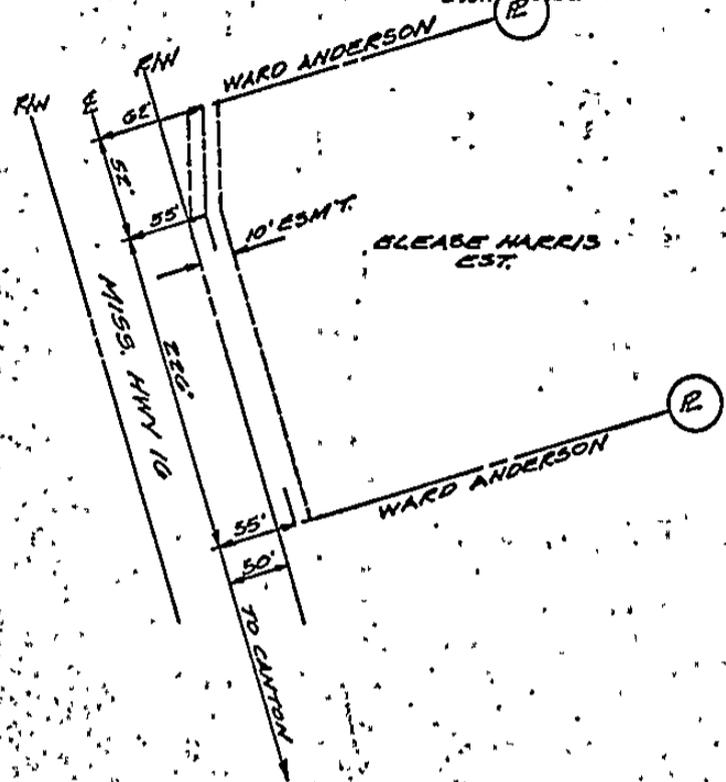
PLEASE HARRIS
Please Harris

Attest:
Corporate Officer

Name of Corporation
By: _____
Title: _____



BOOK 143 PAGE 678



BEGINNING AT THE SOUTH R SAID E OF 10' ESM'T LYING 55' EAST E
 MISS. HWY 16; THENCE NORTH 226' TO A POINT 55' EAST E MISS. HWY
 16; THENCE NORTH 52' TO A POINT 62' EAST E MISS. HWY 16 E BEING
 NORTH E OF SAID 10' ESM'T. LYING IN SEC. 7 TON R3E.

BOOK 123 PAGE 679

STATE OF MISSISSIPPI

COUNTY OF MADISON

Personally appeared before me, the undersigned authority in and for said county and state, the within named CECIL JACKSON one of the subscribing witnesses to the foregoing instrument, who being first duly sworn, deposeth and saith that he saw the above-named

ELEASE HARRIS and _____

whose names are subscribed thereto, sign and deliver the same to South Central Bell Telephone Company, a corporation; and that he, this affiant, subscribed his name as a witness thereto in the presence of said

ELEASE HARRIS and _____

Cecil Jackson

Sworn to and subscribed before me on this 4th day of

Feb, 1927



Billy V. Cooper, Ch. Clerk
Notary Public
By: Shashun, D.C.

STATE OF MISSISSIPPI, County of Madison:

I, Billy V. Cooper, Clerk of the Chancery Court of said County, certify that the within instrument was filed for record in my office this 4 day of February, 1927, at 10:00 o'clock A., and was duly recorded on the 8 day of February, 1927, Book No 123 on Page 677 in my office.

Witness my hand and seal of office, this the 8 of February, 1927.

BILLY V. COOPER, Clerk
By: Shashun, D. C.

Name and Post Office Address of Grantor THOMAS L. JAMES

445

Toll Line CANTON - MADISON CITY

Exchange Line CANTON MISS
tributary to (Exchange)

The property is bounded where the line enters and leaves this property by the property of:
ELEASE HARRIS on the NORTH
VELETA V. DURIGAN on the SOUTH
The poles (or stakes) have the following identification: N/A

to N/A

Authority B 9232L classification 945TC

Area MISSISSIPPI

Approved DISTRICT ENGINEER

Title NORTH

BOOK 143 PAGE 680

SEE ATTACHED SHEET

1005' = 201.80

RIGHT-OF-WAY EASEMENT

FORM 2416 SC
MARCH, 1973

In consideration of the sum of money hereinafter set out and other good and valuable consideration, the adequacy and receipt of which is hereby acknowledged from the South Central Bell Telephone Company, the undersigned, owner(s) of the premises described below, do hereby grant to the South Central Bell Telephone Company, its licenses, agents, successors, assigns, and allied and associated companies, a right of way easement to construct, operate, maintain, add or remove such lines or systems of communications or related services as the grantee may require, consisting of:

- (1) poles, guys, anchors, aerial cables and wires;
- (2) Burled cables and wires, cable terminals, markers, splicing boxes and pedestals;
- (3) Conduits, manholes, markers, underground cables and wires;
- (4) and other amplifiers, boxes, appurtenances or devices

upon over and under a strip of land 10 feet wide across the following lands in MADISON County, State of MISS. generally described as follows:

and, to the fullest extent the undersigned has the power to grant, if at all, over, along and under the roads, streets, or highways adjoining or through said property.

The following rights are also granted: to allow any other person or company to attach wires or lay cable or conduit within the right of way for communications or electric power transmission or distribution; ingress and egress to said premises at all times; to clear the land and keep it cleared of all trees, undergrowth or other obstructions within the easement area; to trim and cut and keep trimmed and cut all dead, weak, leaning or dangerous trees or limbs outside of the easement area which might interfere with or fall upon the lines or systems of communications or power transmission or distribution.

The receipt of TWO HUNDRED ONE AND 89/100 Dollars (\$201.89) is hereby acknowledged by the undersigned.

To have and to hold the above granted easement unto South Central Bell Telephone Company, its successors and assigns forever.

IN WITNESS WHEREOF, the undersigned has signed and sealed this document caused this instrument to be executed by its duly authorized agent on 1-5, 1972.

Signed, sealed and delivered in the presence of:

THOMAS L. JAMES L.S.

Witness

THOMAS L. JAMES L.S.

Cecil Jackson

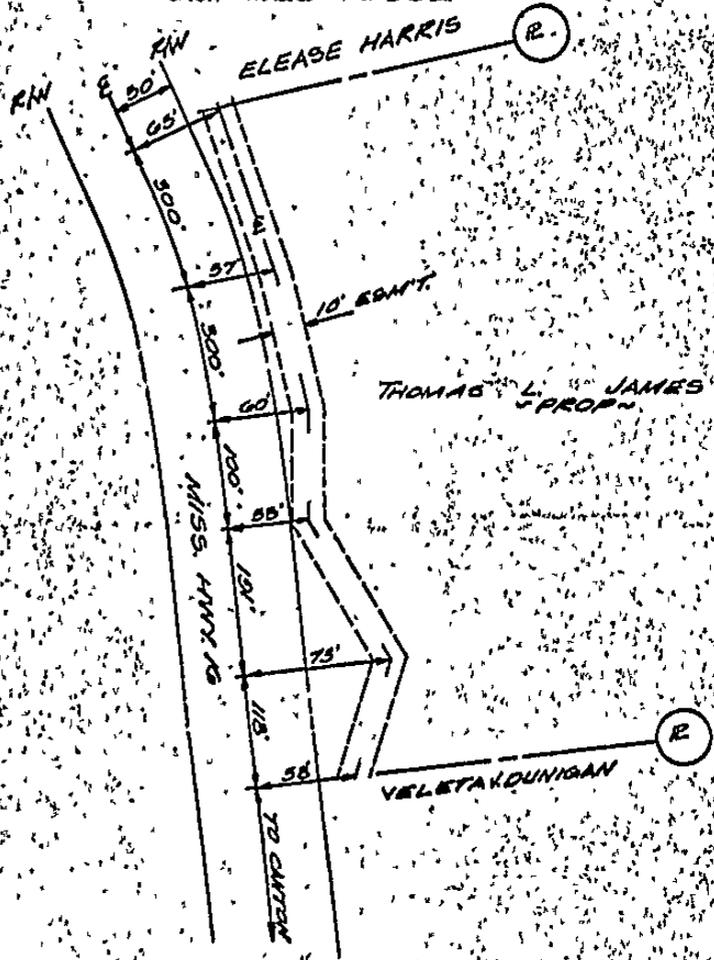
Name of Corporation

Attest: _____
Corporate Officer

By: _____
Title:



BOOK 143 PAGE 681



BEGINNING AT THE SOUTH R SAID & 10' ESM'T LYING 58' EAST OF E OF MISS. HWY 10; THENCE NORTH 118' TO A POINT 73' EAST OF MISS. HWY. 10; THENCE NORTH 191' TO A POINT 55' EAST E OF MISS. HWY. 10; THENCE NORTH 100' TO A POINT 60' EAST E OF MISS. HWY. 10; THENCE NORTH 300' TO A POINT 57' EAST E OF MISS. HWY. 10; THENCE NORTH 300' TO A POINT 65' EAST E OF MISS. HWY. 10 & BEING NORTH R OF SAID 10' ESM'T AND LYING IN SW 1/4 SEC. 6 T9N. R3E.

STATE OF MISSISSIPPI

COUNTY OF MADISON

Personally appeared before me, the undersigned authority in and for said county and state, the within named CECIL JACKSON; one of the subscribing witnesses to the foregoing instrument, who being first duly sworn, deposeth and saith that he saw the above-named THOMAS L. JAMES and _____ whose names are subscribed thereto, sign and deliver the same to South Central Bell Telephone Company, a corporation; and that he, this affiant, subscribed his name as a witness thereto in the presence of said THOMAS L. JAMES and _____

Cecil Jackson

Sworn to and subscribed before me on this 4th day of FEB, 1977.



Billy V. Cooper Ch. Clerk
Notary Public
By: Shashun D.C.


STATE OF MISSISSIPPI, County of Madison:

I, Billy V. Cooper, Clerk of the Chancery Court of said County, certify that the within instrument was filed for record in my office this 4 day of February, 1977, at 10:00 o'clock a.m., and was duly recorded on the 8 day of February, 1977, Book No. 148 on Page 680 in my office.

Witness my hand and seal of office, this the 8 of February, 1977.

BILLY V. COOPER, Clerk

By Shashun D.C.



8

446

Name and Post Office Address of Grantor JAMES JOHNSON
RT 2 EAGERS MISS

Line (Name) TOLL CANTON-YAZOO CITY

Exchange Line (Exchange) CANTON MISS.

The property is bounded where the line enters and leaves this property by the property of: MRS. E. O. WALL on the NORTH WARD ANDERSON on the SOUTH
The poles (or stakes) have the following identification: N/A

to N/A
Authority R2526 Classification 9457C
Area MISS
Approved RELM
Title DISTRICT ENGINEER
NORTH

SEE ATTACHED SHEET
BOOK 143 PAGE 683
168' = 33.60

RIGHT-OF-WAY EASEMENT

FORM 8416 SC
MARCH, 1973

In consideration of the sum of money hereinafter set out and other good and valuable consideration, the adequacy and receipt of which is hereby acknowledged from the South Central Bell Telephone Company, the undersigned, owner(s) of the premises described below, do hereby grant to the South Central Bell Telephone Company, its licenses, agents, successors, assigns, and allied and associated companies, a right of way easement to construct, operate, maintain, add or remove such lines or systems of communications or related services as the grantee may require, consisting of:

- (1) poles, guys, anchors, aerial cables and wires;
- (2) Buried cables and wires, cable terminals, markers, splicing boxes and pedestals;
- (3) Conduits, manholes, markers, underground cables and wires;
- (4) and other amplifiers, boxes, appurtenances or devices

upon over and under a strip of land 10 feet wide across the following lands in MADISON County, State of MISS. generally described as follows:

(SEE ATTACHED SHEET)

and, to the fullest extent the undersigned has the power to grant, if at all, over, along and under the roads, streets, or highways adjoining or through said property.

The following rights are also granted: to allow any other person or company to attach wires or lay cable or conduit within the right of way for communications or electric power transmission or distribution; ingress and egress to said premises at all times; to clear the land and keep it cleared of all trees, undergrowth or other obstructions within the easement area, to trim and cut and keep trimmed and cut all dead, weak, leaning or dangerous trees or limbs outside of the easement area which might interfere with or fall upon the lines or systems of communications or power transmission or distribution.

The receipt of Thirty Three and 40/100 Dollars (\$33.60) is hereby acknowledged by the undersigned.

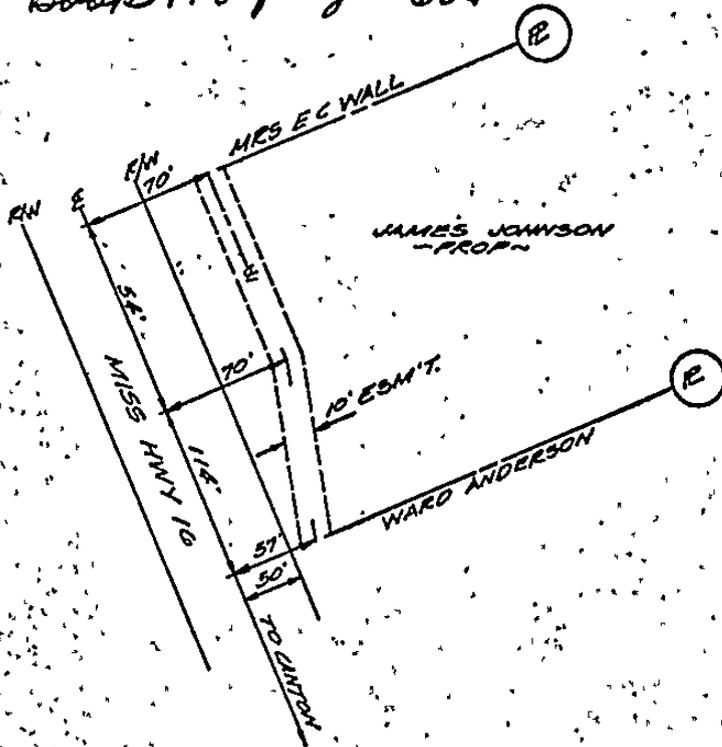
To have and to hold the above granted easement unto South Central Bell Telephone Company, its successors and assigns forever.

IN WITNESS WHEREOF, the undersigned has signed and sealed this document on 1-16, 1973 caused this instrument to be executed by its duly authorized agent

Signed, sealed and delivered in the presence of:
Mary Ophelia Johnson JAMES JOHNSON L.S.
Cecil Jackson James Johnson L.S.
Name of Corporation

Attest: Corporate Officer By: Title:

Book 148 page 684



BEGINNING AT THE SOUTH R SAID E OF 10' ESM'T LYING 57' EAST OF E MISS. HWY. 10; THENCE NORTH 114' TO A POINT 70' EAST OF E MISS. HWY. 10; THENCE NORTH 54' TO A POINT 70' EAST OF E MISS. HWY. 10 & BEING NORTH R OF SAID 10' ESM'T. AND LYING IN SEC. 6 T9N R3E.

BOOK 143 PAGE 685

STATE OF MISSISSIPPI

COUNTY OF MADISON

Personally appeared before me, the undersigned authority in and for said county and state, the within named CECIL JACKSON one of the subscribing witnesses to the foregoing instrument, who being first duly sworn, deposeth and saith that he saw the above-named JAMES JOHNSON and _____ whose names are subscribed thereto, sign and deliver the same to South Central Bell Telephone Company, a corporation; and that he, this affiant, subscribed his name as a witness thereto in the presence of said JAMES JOHNSON and _____

Cecil Jackson

Sworn to and subscribed before me on this 4th day of

Feb, 1977



Billy V. Cooper, Clerk
Notary Public

By: Shelley, D.C.

STATE OF MISSISSIPPI, County of Madison:
I, Billy V. Cooper, Clerk of the Chancery Court of said County, certify that the within instrument was filed for record in my office this 4 day of February, 1977, at 10:00 o'clock A.M., and was duly recorded on the 8 day of February, 1977 Book No. 143 on Page 683 in my office.

Witness my hand and seal of office, this the 8 of February, 1977.
BILLY V. COOPER, Clerk

By Shelley, D.C.

BOOK 148 PAGE 686

SEE ATTACHED SHEET

212-100-00



447

Name and Post Office Address of Grantor

A. C. MCGREGOR
ET AL
CANTON MISS

Toll Line (Name)

CANTON - JAXON CITY

Exchange Line (Exchange)

CANTON

The property is bounded where the line enters and leaves this property by the property of:

U.S. Hwy 51 on the S-E.

W.E. HARRELD on the N-W.

The poles (or stakes) have the following identification:

N/A

Authority R. 22526 classification 957E

Area MISSISSIPPI

Approved G.S. 6300

Title DISTRICT ENGINEER

NORTH

RIGHT-OF-WAY EASEMENT

FORM 8416 SC
MARCH, 1973

In consideration of the sum of money hereinafter set out and other good and valuable consideration, the adequacy and receipt of which is hereby acknowledged from the South Central Bell Telephone Company, the undersigned, owner(s) of the premises described below, do hereby grant to the South Central Bell Telephone Company, its licenses, agents, successors, assigns, and allied and associated companies, a right of way easement to construct, operate, maintain, add or remove such lines or systems of communications or related services as the grantee may require, consisting of:

- (1) poles, guys, anchors, aerial cables and wires;
- (2) Burled cables and wires, cable terminals, markers, splicing, boxes and pedestals;
- (3) Conduits, manholes, markers, underground cables and wires;
- (4) and other amplifiers, boxes, appurtenances or devices

upon over and under a strip of land 10 feet wide across the following lands in MADISON County, State of MISS. generally described as follows:

(SEE ATTACHED SHEET).

and, to the fullest extent the undersigned has the power to grant, if at all, over, along and under the roads, streets, or highways adjoining or through said property.

The following rights are also granted; to allow any other person or company to attach wires or lay cable or conduit within the right of way for communications or electric power transmission or distribution; ingress and egress to said premises at all times; to clear the land and keep it cleared of all trees, undergrowth or other obstructions within the easement area; to trim and cut and keep trimmed and cut all dead, weak, leaning or dangerous trees or limbs outside of the easement area which might interfere with or fall upon the lines or systems of communications or power transmission or distribution.

The receipt of ONE HUNDRED AND N9 100 Dollars (\$100.00) is hereby acknowledged by the undersigned.

To have and to hold the above granted easement unto South Central Bell Telephone Company, its successors and assigns forever.

IN WITNESS WHEREOF, the undersigned has signed and sealed this document caused this instrument to be executed by its duly authorized agent on 1-6-77, 1977

Signed, sealed and delivered in the presence of: A. C. MCGREGOR L.S.

Witness: A. C. MCGREGOR L.S.

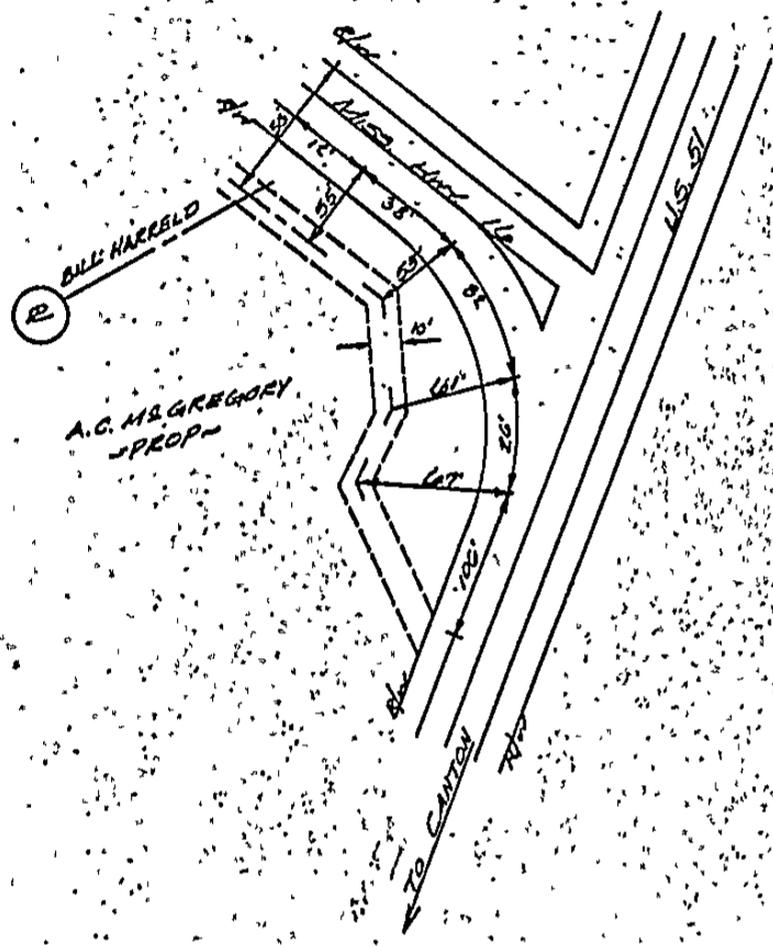
Cecil Jackson Name of Corporation

Attest: Corporate Officer By: Title:



1/2 SP. 1/2

BOOK 143 PAGE 687



BEGINNING AT THE NORTH R SAID 10' EASEMENT LYING 55' SOUTH WESTERLY OF & MISS. HWY 16; THENCE SOUTHERLY 12' TO A POINT 55' SOUTH WESTERLY OF & MISS HWY 16; THENCE SOUTHERLY 38' TO A POINT 53' SOUTH WESTERLY OF & MISS HWY 16; THENCE SOUTHERLY 62' TO A POINT 61' SOUTH WESTERLY OF & MISS HWY 16; THENCE SOUTHERLY 26' TO A POINT 56' SOUTH WESTERLY OF & MISS. HWY 16; THENCE SOUTHERLY 106' TO A POINT 50' WEST OF & U.S. HWY 51 AND BEING SOUTH END OF SAID 10' EASEMENT AND LYING IN SEC. 18 TOW. R3E.

BOOK 143 PAGE 688

STATE OF MISSISSIPPI

COUNTY OF MADISON

Personally appeared before me, the undersigned authority in and for said county and state, the within named CECIL JACKSON, one of the subscribing witnesses to the foregoing instrument, who being first duly sworn, deposeth and saith that he saw the above-named A.C. MCGREGOR and _____ whose names are subscribed thereto, sign and deliver the same to South Central Bell Telephone Company, a corporation; and that he, this affiant, subscribed his name as a witness thereto in the presence of said

A.C. MCGREGOR and _____

Cecil Jackson

Sworn to and subscribed before me on this 4th day of



FEB, 19 77

Billy V. Cooper, Ch. Clerk
Notary Public

By: Shelley, D.C.


STATE OF MISSISSIPPI, County of Madison:

I, Billy V. Cooper, Clerk of the Chancery Court of said County, certify that the within instrument was filled for record in my office this 4 day of February, 1977, at 10:00 o'clock A., and was duly recorded on the 9 day of February, 1977, Book No. 143 on Page 686 in my office.

Witness my hand and seal of office, this the 8 of February, 1977.

BILLY V. COOPER, Clerk

By Shelley D. C.



BOOK 148 PAGE 639

SEE ATTACHED SHEET

271 = 54.20

Name and Post Office Address of Grantor **MRS. E. C. WALL**
ET 3 Canton Miss
448

Line **TOLL CANTON-YAZOO CITY**
(Name)
Exchange Line **CANTON, MISS.**
(Exchange)tributary to

The property is bounded where the line enters and leaves this property by the property of:
VELETA DINIGAN on the NORTH
JAMES JOHNSON on the SOUTH
The poles (or stakes) have the following identification:
N/A

Authority **P-92520** classification **957E**
Area **MISS.**
Approved **D. E. CLARK**
Title **DISTRICT ENGINEER**
NORTH

FORM 8416 SC MARCH, 1973

RIGHT-OF-WAY EASEMENT

In consideration of the sum of money hereinafter set out and other good and valuable consideration, the adequacy and receipt of which is hereby acknowledged from the South Central Bell Telephone Company, the undersigned, owner(s) of the premises described below, do hereby grant to the South Central Bell Telephone Company, its licensees, agents, successors, assigns, and allied and associated companies, a right of way easement to construct, operate, maintain, add or remove such lines or systems of communications or related services as the grantee may require, consisting of:

- (1) ~~poles, guys, anchors, aerial cables and wires,~~
- (2) Burled cables and wires, cable terminals, markers, splicing boxes and pedestals;
- (3) Conduits, manholes, markers, underground cables and wires;
- (4) and other amplifiers, boxes, appurtenances or devices

upon over and under a strip of land 10 feet-wide across the following lands in MADISON County, State of MISS. generally described as follows:

SCBT Co. Will have CA. AT NO EXPENSE TO PROP OWNER. FOR TELEPHONE CA. USE ONLY. (SEE ATTACHED SHEET)

and, to the fullest extent the undersigned has the power to grant, if at all, over, along and under the roads, streets, or highways adjoining or through said property.

The following rights are also granted: to allow any other person or company to attach wires or lay cable or conduit within the right of way for communications or electric power transmission or distribution; ingress and egress to said premises at all times; to clear the land and keep it cleared of all trees, undergrowth or other obstructions within the easement area, to trim and cut and keep trimmed and cut all dead, weak, leaning or dangerous trees or limbs outside of the easement area which might interfere with or fall upon the lines or systems of communications or power transmission or distribution.

The receipt of FIFTY FOUR and 20/100 700 Dollars (54.20) is hereby acknowledged by the undersigned.

To have and to hold the above granted easement unto South Central Bell Telephone Company, its successors and assigns forever.

IN WITNESS WHEREOF, the undersigned has signed and sealed this document caused this instrument to be executed by its duly authorized agent on JAN 11, 1972

Signed, sealed and delivered in the presence of:

MRS. E. C. WALL L.S.

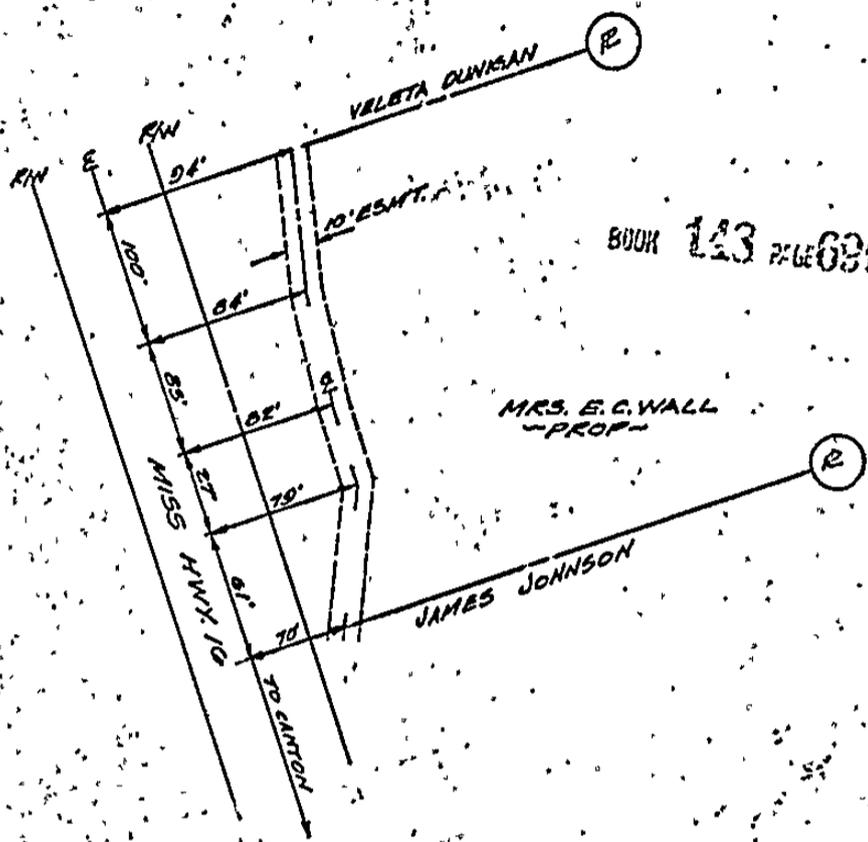
[Signature]
WITNESS
[Signature]

Mrs. E. C. Wall L.S.

Name of Corporation

Attest: [Signature]
Corporate Officer

By: _____ Title: _____



BOOK 143 PAGE 620

BEGINNING AT THE SOUTH PL SAID E OF 10' ESM'T LYING 10' EAST OF E. MISS HWY. 10; THENCE NORTH 61' TO A POINT 79' EAST OF E MISS. HWY. 10; THENCE NORTH 27' TO A POINT 82' EAST OF E OF MISS. HWY. 10; THENCE NORTH 83' TO A POINT 84' EAST OF E OF MISS. HWY. 10; THENCE NORTH 100' TO A POINT 94' EAST OF E OF MISS HWY. 10; AND BEING NORTH 12' OF SAID 10' ESM'T. AND LYING IN SEC. 6 T5N R3E.

BOOK 143 PAGE 691

STATE OF MISSISSIPPI

COUNTY OF MADISON

Personally appeared before me, the undersigned authority in and for said county and state, the within named CECIL JACKSON, one of the subscribing witnesses to the foregoing instrument, who being first duly sworn, depose and saith that he saw the above-named

MRS E.C. WALL and _____

whose names are subscribed thereto, sign and deliver the same to South Central Bell Telephone Company, a corporation; and that he, this affiant, subscribed his name as a witness thereto in the presence of said

MRS E.C. WALL and _____

Cecil Jackson

Sworn to and subscribed before me on this 4th day of

FEB, 1927



Billy V Cooper Ch. Clerk
Notary Public
By: Shelley, D.C.

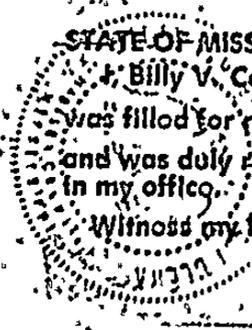
STATE OF MISSISSIPPI, County of Madison:

Billy V. Cooper, Clerk of the Chancery Court of said County, certify that the within instrument was filed for record in my office this 4 day of February, 1927, at 10:00 clock A.M., and was duly recorded on the 8 day of February, 1927, Book No. 143 on Page 689 in my office.

Witness my hand and seal of office, this the 8 of February, 1927.

BILLY V. COOPER, Clerk

By Shelley D.C.



FOR AND IN CONSIDERATION of the sum of Ten Dollars (\$10.00), cash in hand paid; and other good and valuable considerations, the receipt and sufficiency of all of which is hereby acknowledged, the undersigned UNIFIRST, INC., does hereby sell, convey and warrant unto WAYNE DURHAM, INC., the following described land and property situated in the County of Madison, State of Mississippi, to wit:

Lot 9-H TRACELAND NORTH, PART III, a subdivision according to a map or plat thereof of file and of record in the office of the Chancery Clerk of Madison County, in Plat Book 5 at Page 48 thereof.

IT IS AGREED AND UNDERSTOOD that the taxes for the current year have been prorated on an estimated basis, and when said taxes are actually determined, if the proration as of this date is incorrect, then the grantor agrees to pay to said grantees or their assigns any deficit on an actual proration.

THIS CONVEYANCE is subject to any and all recorded building restrictions, rights of way, easements, or mineral reservations applicable to the above described property.

IN WITNESS WHEREOF, the undersigned has caused this instrument to be executed by its duly authorized officer this the 6th day of January 1977.

UNIFIRST, INC

BY: G. L. Oates, President

ATTEST:

BY: Raymond K. Miller
Raymond K. Miller, Vice President

STATE OF MISSISSIPPI
COUNTY OF HINDS

PERSONALLY came and appeared before me, the undersigned authority in and for the jurisdiction aforesaid, and while within my official jurisdiction, G. L. Oates and Raymond K. Miller, known to me to be the President and Vice President, respectively of the within named UNIFIRST, INC., who acknowledged that they signed, sealed and delivered the above foregoing instrument of writing on the day and for the purposes therein mentioned for and on behalf of said corporation and as its own act and deed, they having been first authorized so to do.

WITNESS MY SIGNATURE AND OFFICIAL SEAL OF OFFICE this the 6th day of January 1977.

Gloria M. Dawson
NOTARY PUBLIC

My Commission Expires:

My Commission Expires June 18, 1980



STATE OF MISSISSIPPI, County of Madison:

I, Billy V. Cooper, Clerk of the Chancery Court of said County, certify that the within instrument was filed for record in my office this 4 day of February, 1977, at 12:45 o'clock P M., and was duly recorded on the 8 day of February, 1977, Book No. 148 on Page 692 in my office.

Witness my hand and seal of office, this the 8 of February, 1977.

BILLY V. COOPER, Clerk

By [Signature] D. C.

FOR AND IN CONSIDERATION of the sum of Ten Dollars (\$10.00) cash in hand paid and other good and valuable consideration, the receipt and sufficiency of which is hereby acknowledged, We, Lillie Mae Bennett and Lucinda Hughes, Co-Executrixes of the Estate of Josephine Moreland, Deceased, evidenced by that Final Decree rendered November 26th, 1975, in the Chancery Court of Madison County, Mississippi, Cause No. 21-965, do hereby remise, release, convey and forever quitclaim unto Lillie Mae Bennett, Lucinda Hughes, and Tommy Coleman, Grantees, as tenants in common, the following described real property lying and being situated in the City of Canton, Madison County, Mississippi, to-wit:

A lot in the City of Canton, County of Madison, State of Mississippi, described as: 50 feet evenly off the east end of Lot No. 8 of Block "D" of Carrol Smith Subdivision as shown on the plat of said subdivision as recorded in Plat Book No. 3 in the office of the Chancery Clerk of said Madison County, said lot being 50 feet East and West by 50 feet North and South.

WITNESS OUR SIGNATURES on this the 7th day of

February, 1976.

Lillie Mae Bennett
Lillie Mae Bennett


Lucinda Hughes
Lucinda Hughes

STATE OF MISSISSIPPI
COUNTY OF MADISON

PERSONALLY APPEARED before me, the undersigned authority in and for the jurisdiction above mentioned, LILLIE MAE BENNETT, and LUCINDA HUGHES, Co-Executrixes of the Estate of Josephine Moreland, Deceased, who acknowledged to me that they did sign and deliver the above and foregoing instrument on the date and for the purposes therein stated.

GIVEN UNDER MY HAND and official seal on this the 7th day of February, 1976.

Jack A. Parker
Notary Public



STATE OF MISSISSIPPI, County of Madison:

I, Billy V. Cooper, Clerk of the Chancery Court of said County, certify that the within instrument was filed for record in my office this 4 day of February, 1977, at 11:45 o'clock A. M., and was duly recorded on the 8 day of February, 1977, Book No. 148 on Page 693 in my office.

Witness my hand and seal of office, this the 8 of February, 1977.

BILLY V. COOPER, Clerk

By [Signature] D.C.

1140

449

BOOK 148 PAGE 694

WARRANTY DEED

FOR AND IN CONSIDERATION of the sum of Ten (\$10.00) Dollars, cash in hand paid; and other good and valuable considerations, the receipt and sufficiency of which is hereby acknowledged, the undersigned, BOB ALLEN CONSTRUCTION CO., INC., does hereby sell, convey and warrant unto MICHAEL A. NOONE and wife, JOYCE R. NOONE, as joint tenants with full rights of survivorship, and not as tenants in common, the land and property which is situated in the County of Madison, State of Mississippi, described as follows, to-wit:

Lot 16, Gateway North, Part II, a subdivision according to the map or plat thereof which is of record in the office of the Chancery Clerk of Madison County, at Canton, Mississippi, in Plat Book 5 at Page 44, reference to which is hereby made in aid of and as a part of this description.

IT IS AGREED and understood that the taxes for the current year have been prorated as of this date on an estimated basis, and when said taxes are actually determined, if the proration as of this date is incorrect, then the grantor agrees to pay to said grantees or their assigns any deficit on an actual proration.

THIS CONVEYANCE is subject to those certain restrictive covenants recorded in the office of the Chancery Clerk of Madison County, Mississippi, in Book 409 at Page 726 and in Book 416 at Page 97.

THIS CONVEYANCE is subject to any and all recorded building restrictions, right of ways, easements or mineral reservations applicable to the above described property.

WITNESS the respective hand and signature of the undersigned Grantor hereto affixed on this the 1st day of February, 1977.

BOB ALLEN CONSTRUCTION CO., INC.

By: Robert S. Allen
President

STATE OF MISSISSIPPI

COUNTY OF HINDS

PERSONALLY came and appeared before me, the undersigned authority in and for the jurisdiction aforesaid, and while within my official jurisdiction, Robert D. Allen, personally known to me to be the President of the within named BOB ALLEN CONSTRUCTION CO., INC., who acknowledged that he signed and delivered the above and foregoing instrument of writing on the day and for the purposes therein mentioned for and on behalf of said corporation and as its own act and deed, he having been first duly authorized so to do.

WITNESS MY SIGNATURE AND OFFICIAL SEAL OF OFFICE on this the 1st day of February, 1977.



John M. Fullinger
NOTARY PUBLIC

My Comm. Expires:

1-19-80

STATE OF MISSISSIPPI, County of Madison:

I, Billy V. Cooper, Clerk of the Chancery Court of said County, certify that the within instrument was filed for record in my office this 4 day of February, 1977, at 12:45 o'clock P.M., and was duly recorded on the 8 day of February, 1977, Book No. 148 on Page 694 in my office.

Witness my hand and seal of office, this the 8 of February, 1977.

BILLY V. COOPER, Clerk

By Shashun D. C.

BOOK 148 PAGE 696
QUITCLAIM DEED

453

FOR AND IN CONSIDERATION of the sum of Ten Dollars (\$10.00) cash in hand paid and other good and valuable consideration, the receipt and sufficiency of which is hereby acknowledged, I, JAMES WESTLEY MIGGINS, Grantor, do hereby remise, release, convey and forever quitclaim unto G. M. CASE and CLARENCE CHINN, Grantees, all of my estate, right, title and interest in and to the following described real property lying and being situated in the City of Canton, Madison County, Mississippi, to-wit:

Lot 2, less East 5 feet S/S Franklin Street
(Bk 84-363) & Bldg. (Bk 93-525)

which said property may also be described as:

A parcel of land situated east of the Illinois Central Railroad which parcel is a part of Lot Two (2) on the south side of Franklin Street according to map of the City of Canton, Madison County, Mississippi, prepared by George & Dunlap in 1898, and which parcel is more particularly described as follows: Beginning at the northwest corner of said Lot Two (2) and running thence South a distance of one hundred thirty two and five tenths (132.5) feet along the west line of said lot two (2) thence east a distance of fifty (50) feet along a line parallel with the south line of Franklin Street to the east line of what is known as the Otis Chinn property thence north a distance of one hundred thirty-two and one-half (132-1/2) feet along said Otis Chinn property to the south line of Franklin Street; thence west along the south line of Franklin Street a distance of 50 feet to the point of beginning.

WITNESS MY SIGNATURE on this the 4TH day of February, 1977.


James Westley Miggins

STATE OF MISSISSIPPI
COUNTY OF MADISON



BOOK 148 PAGE 697

PERSONALLY APPEARED before me, the undersigned authority in and for the jurisdiction above mentioned, JAMES WESTLEY MIGGINS, who acknowledged to me that he did sign and deliver the above and foregoing instrument on the date and for the purposes therein stated.

GIVEN UNDER MY HAND and official seal on this the 4 day of February, 1977.

Billy V. Cooper, Ch. Clerk
Notary Public

My: Shashmy, D.C.



STATE OF MISSISSIPPI, County of Madison:
I, Billy V. Cooper, Clerk of the Chancery Court of said County, certify that the within instrument was filled for record in my office this 4 day of February, 1977, at 1:30 o'clock P. M., and was duly recorded on the 8 day of February, 1977, Book No. 148 on Page 696 in my office.
Witness my hand and seal of office, this the 8 of February, 1977.

BILLY V. COOPER, Clerk
By Shashmy D. C.

WARRANTY DEED

BOOK 148 PAGE 698-155

INDEXED

FOR AND IN CONSIDERATION of the sum of Ten Dollars (\$10.00) cash in hand paid and other good and valuable consideration, the receipt and sufficiency of which are hereby acknowledged, I, JEFF D. PACE, do hereby convey and warrant unto C. P. BUFFINGTON and IDA MARY BUFFINGTON the following described property lying and being situated in the City of Canton, Madison County, Mississippi and more particularly described as follows, to-wit:

All of Myers Subdivision, a subdivision according to a map or plat thereof which is on file and of record in the Chancery Clerk's office of Madison County, Mississippi in Plat Book 5 at Page 64 thereof, LESS AND EXCEPT Lots 1 through 10 inclusive.

This conveyance is made subject to the following exceptions:

1. Restrictive Covenants recorded on July 16, 1975 in Trust Deed Book 411 at Page 834, in said Clerk's office.
2. Zoning ordinance of the City of Canton, Mississippi.
3. Ad valorem taxes for the year 1977, which taxes are to be paid none by the Grantor and all by the Grantees.
4. Any and all easements of record for utilities.

The warranty herein does not extend to the oil, gas and minerals but the Grantor nevertheless conveys to the Grantees all oil, gas and mineral interest owned by him immediately prior to the execution of this deed.

The Grantor warrants that the within described property is not and never has been any part of his homestead.

WITNESS MY SIGNATURE on this the 2nd day of February, 1977.


Jeff D. Pace

STATE OF MISSISSIPPI

COUNTY OF MADISON

BOOK 148 PAGE 699

This day personally appeared before me, the undersigned authority in and for the aforesaid jurisdiction, JEFF D. PACE who acknowledged that he signed and delivered the above and foregoing Warranty Deed on the day and year therein mentioned as and for his act and deed.

Given under my hand and seal of office on this the 2 day of February, 1977.

R. M. Decker
Notary Public

My commission expires:
10-23-79



STATE OF MISSISSIPPI, County of Madison:

I, Billy V. Cooper, Clerk of the Chancery Court of said County, certify that the within instrument was filed for record in my office this 4 day of February, 1977, at 3:00 o'clock P. M., and was duly recorded on the 8 day of Feb., 1977, Book No. 148 on Page 698 in my office.

Witness my hand and seal of office, this the 8 of February, 1977

BILLY V. COOPER, Clerk

By [Signature] D. C.